CITY OF GREENSBORO, NORTH CAROLINA

HISTORIC ARCHITECTURE SURVEY UPDATE, PHASE I-B

PREPARED FOR:

City of Greensboro Housing and Community Development Department P.O. Box 31316 Greensboro, NC 27402

And

North Carolina State Historic Preservation Office 4617 Mail Service Center Raleigh, NC 2799-4671

PREPARED BY:

Circa, Inc. 16 North Boylan Avenue Raleigh, NC 27603

August 2008

Contents

1.0)	Pro	iect	His	torv
┷.∖	,	ıv	ICCL	1113	LUIV

- 2.0 Scope of Work and Methodology for Phase I-b
 - 2.1 Survey Products

Database

Files

Maps

Photographs

- 3.0 Neighborhoods and Themes
- 4.0 Summary of Survey Findings
 - 4.1 Demolitions
 - 4.2 Study List Properties
- 5.0 Suggestions for Phase 1-c
 - **5.1 Suggestions for Future Survey Themes**
- 6.0 Thanks and Acknowledgements
- 7.0 Neighborhood Synopses

Asheboro Street /South Greensboro

Benbow Road

Bessemer

Edgeville

Guilford College

Ham Town

Hamilton Lakes

Highland Park West

Jonesboro

Kirkwood/ Browntown

Lake Daniel

Latham Park

McAdoo Heights

Piedmont Heights

Pomona Mill

Rankin

Westerwood

White Oak/ Proximity/Revolution

Appendix

Appendix A List of Greensboro's National Register Properties

Appendix B List of Survey Site Numbers Assigned During Phase I-b

Appendix C Maps of Phase I-b Survey Areas Shaded by Integrity

Appendix D List of Demolished Properties

Appendix E Qualifications of Circa, Inc. Staff

I.0 Project History

This report summarizes the findings of the second phase (Phase I-b) of an architectural survey update project currently planned to have three phases. Following Phase I-a, conducted by Circa in 2007, Phase I-b is the second of two phases devoted to updating data on previously recorded properties. The project was funded by the City of Greensboro (City) with a federal matching grant from the National Park Service administered by the North Carolina State Historic Preservation Office (HPO). The total cost of Phase I-b was \$32,500. The City also provided in-kind clerical services as well as technical support and project management. The HPO has awarded the City a third matching grant for Phase II, which is expected to begin in the fall of 2008.

Phase I-b builds upon the City's past architectural inventories, the first of which was conducted in 1975-1976 by M. Ruth Little. Ms. Little's work resulted in a report entitled "An Inventory of Historic Architecture: Greensboro, North Carolina." Callie Dalton conducted a second, more comprehensive survey in 1989-90. More than 3,000 properties were recorded on state-issued survey forms and 35 mm black and white photographs were taken of each property. The products of this survey are archived at the HPO and formed the basis for the current survey update. In 1992, architectural historian Marvin A. Brown produced National Register nominations for numerous individual resources and districts identified by Ms. Dalton. A list of Greensboro's National Register-listed properties is included at the end of this report as Appendix A. The culmination of over fifteen years of survey work was the publication in 1995 of Mr. Brown's book *Greensboro: An Architectural Record*. Preservation Greensboro, the Junior League of Greensboro, and the City provided funds for the book.

Greensboro has experienced considerable growth and change since the last comprehensive survey was completed in 1989-1990. The update of the architectural survey will support future planning efforts in the City by entering the data in a digital format and identifying areas worthy of National Register listing or other preservation measures. A primary purpose of the project is to document changes, such as demolitions, additions and other alterations, to previously surveyed properties and to identify any unrecorded properties built through the 1965s that now merit documentation. Circa, Inc. of Raleigh (Appendix B) was awarded the contract for the Phase I-b conducted between January and August of 2008. This report summarizes the findings of Phase I-b, which included the survey of roughly 1,300 properties, more than 1,200 of which had been recorded during the 1989-90 survey.

An important aspect of the survey update is the conversion of the architectural survey records to digital formats, in keeping with new HPO-issued standards for architectural surveys. Digital photography and databases will allow the City and HPO to map the locations of historic properties and neighborhoods in a Geographic Information System (GIS), thereby making the survey information more accessible to the general public and government agencies who utilize it for planning proposes.

2. 0 Scope of Work and Methodology for Phase I-b

The scope of work for Phase I-b included field visits to approximately 1,250 properties originally surveyed by Ms. Dalton in 1989-90 (Appendix C). It is important to note that Ms. Dalton's project did not comprehensively survey any of Greensboro's neighborhoods. Instead, properties recorded by Ms. Dalton reflect a sampling of buildings within each neighborhood. Streets as well as the properties on them that were at least fifty years old appear to have been selected randomly for survey. Not all properties, or even all historic properties, on a given street were recorded.

To most efficiently use project resources, the City determined that Phases I-a and I-b would consist primarily of updating the survey files from the 1989-90 survey. Using this approach, Circa skipped many quality buildings while in the field. It is hoped that these will be revisited in a future phase of work.

Circa staff recorded properties in the field on the City of Greensboro's tablet PC. A GIS-based program, ArcTablet, was installed on the computer specifically for the survey project. The ArcTablet program provided streets, parcels and building footprints for each of the survey areas. In the field, each property's building footprint was selected on the screen, bringing up a digital survey form. Geographical information about each property, such as address and parcel identification number, as well as an architectural and historical description based on analysis of images, past survey work, and additional resources was entered directly into the database in the field.

At the end of each stage of the survey the data collected was exported into the Historic Preservation Office's Access-based survey database. When the fieldwork phase of the survey was complete, the survey database was edited, where necessary, and one set of survey forms was printed. The corresponding maps were attached to these forms which will be housed at the HPO. A digital version of the data will be kept by both the City and the HPO.

The documentation of buildings demolished since the 1989-1990 survey presented some difficulties for the surveyors. If a building was recorded on a 1989-1990 survey form and it was not present upon field inspection in 2007, the address was entered on the list of demolished properties attached as Appendix D. If the building footprint was still visible in the GIS data on the tablet, the property was recorded as demolished in the ArcMap database. If the building footprint was no longer visible in the GIS data, either removed to show an empty lot or replaced with the footprint of a new building, the demolition was added into the final database manually by Todd Hayes, City of Greensboro GIS Division, at the end of the fieldwork phase of the project. These manual additions to the database are not consistently displayed in the neighborhood maps; this is largely dependent on how the demolition was handled by the County tax office, allowing for some demolished building footprints

to be resurrected and others to remain absent from project maps. If a new building was constructed in place of the original one, it was assigned a survey site number in the field, a photograph was taken and it was recorded in the database as "demolition; new construction."

The original scope of work for Phase I-b was to record representative examples of property types in each mill village. In the mill villages, where large numbers of houses were built from a single house plan, data collection can be streamlined by taking update photos and doing data entry only for a largely intact representative example of each house type. Instead, during the course of the project it was determined for two reasons that the mill villages would be updated by recording each of the buildings surveyed in 1989-1990: 1) the number of surveyed properties specified in the scope of work for Phase I-b permitted more extensive documentation; and 2) recording these properties individually resulted in a more thorough understanding of the overall integrity of the mill villages.

In addition to the 1,244 properties updated, 89 properties were surveyed for the first time in four new survey areas - Benbow Road, Hamilton Lakes, Kirkwood and Browntown. These neighborhoods were surveyed selectively, only recording properties within the approximate boundaries of these areas, provided by Mike Cowhig,, and listed in the Guilford County tax records with pre-1965 construction dates.

The Overseas Replacement Depot was also specified as an area for new survey of properties dating from 1945-1965. The Overseas Replacement Depot began as Basic Training Camp-10 in 1943 when the United States Army developed 650 acres in the Edgeville community to process soldiers going to and returning from the World War II effort overseas. The depot closed in 1946, three years after it opened, but constructed 900 prefabricated buildings in its short tenure. In Marvin Brown's 1995 text *Greensboro: An Architectural Record,* he states that the majority of the buildings associated with the depot have been demolished, but that some of the temporary frame structures remain. Fieldwork conducted during Phase I-b did not identify any structures associated with the depot. There is a concentration of warehouse structures south of East Bessemer Avenue and just west of North English Street. These structures are plain forms with gable and flat roofs, finished in synthetic siding with vinyl windows and doors. Whether these structures, underneath the alterations, are associated with the depot is unknown.

The Phase 1-b scope of work also included the identification of properties dating from the mid-twentieth century in all 15 survey areas, including the Overseas Replacement Depot, for more in-depth study in a future phase of work. The work completed on this task during Phase 1-a included the Phase 1-b survey areas, therefore, no properties were recorded for this task in Phase 1-b. A completed list of these resources including a survey site number, the resource's name, address, and a very brief description can be found in Appendix E of the Phase 1-a report.

2.1 Survey Products

The Phase I-b survey update produced five main products: an Access database, paper survey forms, digital photographs, maps, and GIS shapefile. Each of these products is described in more detail below. A list of demolished buildings was also produced.

Database

At the start of the project, the City received the HPO's Access-based survey database for recording information about historic properties. This database replaces the paper survey forms that have been used by the HPO since the 1970s. In the past, the HPO assigned a unique survey site number to properties individually recorded on their own forms, usually printed on yellow paper (hence the moniker "yellow form") and to the city blocks or other clusters of properties (recorded on "green forms"). Most of the properties recorded on green forms did not have a survey site number. The only green form properties that were given their own survey site number were those that were also recorded on yellow forms. The survey site number references the HPO's tracking and file organizational system.

HPO's new survey database requires that every individual property be assigned a survey site number, a unique identifier necessary for entry of a property in the HPO's GIS. An important component of this project was assigning new survey site numbers to buildings in groups, most often city blocks, previously recorded on green forms and identified by a single survey site number. In Phase I-b, there were instances in which more than thirty properties were recorded on a single green form and shared one survey site number. The old system complicated counting the total number of properties surveyed and created difficulties in analyzing survey data.

For Phase I-b, the HPO allotted survey site numbers GF 4967 through GF 6216. Circa staff assigned a new survey site number to each individual property surveyed on the old green forms. In order to reduce confusion in the field, these numbers were assigned prior to fieldwork and pre-entered into the database. As a result of this procedure, properties demolished since 1989-1990 were assigned survey site numbers.

Individual properties previously recorded on yellow forms retained their original survey site numbers in most cases. Initially, old survey site numbers assigned to green forms were reassigned but, in consultation with HPO staff after the completion of the first 500 properties, it was decided that all properties covered by green forms, except for those also recorded individually on yellow forms, would be assigned new survey site numbers (i.e. the survey site number for the green form would not be reassigned). Properties in the first batch of 500 that had received reassigned green form survey site numbers were in turn given new survey site numbers form the batch allotted for Phase I-b. For cross reference, a field titled "Old SSN" was added to house the survey site number of the green form that originally covered property.

Paper Files

Circa staff was responsible for entering all of the new survey site numbers and property information into the survey database. A paper report form was printed from the database for every property recorded. The forms, maps, and corresponding digital photographs were assembled and added to the HPO's paper files.

Maps

Two types of maps were created through this project. The first are neighborhood maps that delineate the broad geographical areas surveyed and illustrate the location of surveyed properties. The second set of maps is of blocks (for example, the 1500 block of Maple Street) within neighborhoods. The block maps are labeled with the street address numbers and have been attached to the block survey forms to provide a geographical reference for the individual properties recorded on each street.

Photographs

Each digital photograph taken for Phase I-b was assigned a unique electronic label per HPO standards. The photo label begins with the survey site number, followed by the city identifier ("Gboro"), address or property name, initials of the photographer and month and year of photography. If more than one photo of a property was taken, a numeric tag was appended at the end of the photo label. For example, the house at 1001 Hern Avenue in Bessemer is electronically labeled as:

A second view of the same property, or an outbuilding on the parcel, would be labeled as:

Circa provided a DVD of all photos produced in Phase I-b to both the HPO and the City. On the DVD, each neighborhood is contained within a neighborhood file, and the survey site number arranges each individual photo numerically.

GIS Shapefile

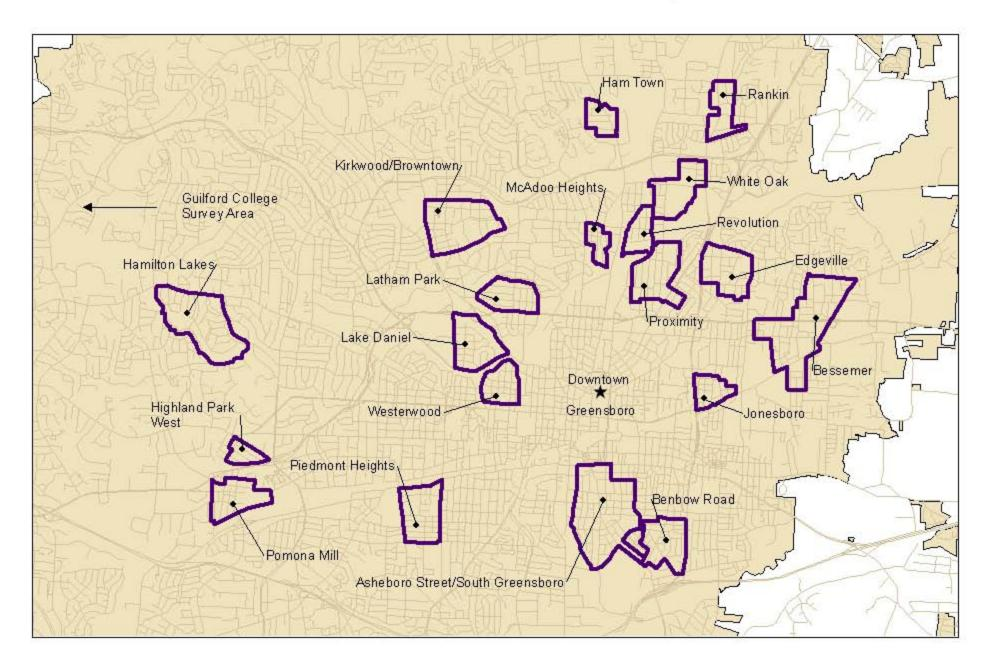
A GIS shapefile of the survey data, attached to the City's building footprint coverage, was also a product of the Phase I-b survey. This information is viewable through ArcView based programs, such as ArcMap, and will be included in the statewide historic properties coverage. The shapefile was used in conjunction with other city and county data sets to create the maps used in this report.

3.0 Neighborhoods and Themes

The following neighborhoods or geographical areas were surveyed during Phase I-b:

- Asheboro Street/South Greensboro
- Benbow Road

Greensbor Phase 1b Survey Areas



- Bessemer
- Edgeville
- Guilford College
- Ham Town
- Hamilton Lakes
- Highland Park West
- Jonesboro
- Kirkwood/Browntown
- Lake Daniel
- Latham Park
- McAdoo Heights
- Piedmont Heights
- Pomona Mill
- Rankin
- Westerwood
- White Oak/Proximity/Revolution

For the sake of organization and data entry, each property recorded as part of this project had to be assigned to a neighborhood or geographical area. The neighborhood boundaries used for this survey do not necessarily correlate precisely with historic subdivision boundaries, neighborhood association boundaries, or present-day community sentiment. The neighborhood boundaries used for this survey are not definitive and if, as part of a future phase of work, National Register historic districts are created, their boundaries may vary from those used in this report.

It should be noted that the thirty-two properties surveyed in the Westerwood neighborhood were not part of the scope of work outlined in the contract for Phase I-b. These properties should have been surveyed as part of Phase I-a, but were omitted because their files had been inadvertently placed in the Latham Park folder instead of the Westerwood folder, and Latham Park wasn't part of Phase I-a. When Latham Park was surveyed in Phase I-b, two streets in Westerwood (Hampton and Guilford) were recorded before the error was discovered. Because the photographs had been taken and the survey forms completed, these properties are included in the database and the report.

4.0 Summary of Survey Findings

At the end of this report is a synopsis of each neighborhood or geographic area recorded as part of Phase I-b. Each synopsis contains a location description and map, a brief historical narrative, a description of the overall landscape and types of architecture, as well as a discussion of the neighborhood's overall integrity. Photos illustrate typical buildings or views. Recommendations for future work are found at the end of the synopsis. Each neighborhood is assigned a "priority level" for future survey efforts, summarized as follows:

High Priority: Asheboro Street/South Greensboro, Lake Daniel, Latham Park, Westerwood, White Oak/Proximity

High priority neighborhoods have excellent physical integrity of both buildings and landscape and have clearly defined geographic and/or historic boundaries. These areas are likely to qualify for the National Register of Historic Places. Additional survey yielding comprehensive coverage of these areas is merited.

Medium Priority: Benbow Road, Bessemer, Highland Park West, McAdoo Heights, Piedmont Heights, Kirkwood/Browntown

Medium priority neighborhoods have good integrity overall, but the density of resources that are more than fifty years of age is not as great as in high priority neighborhoods. Districts eligible for listing in the National Register are unlikely in these areas. Future comprehensive survey should be limited to areas with a sufficient concentration of properties at least fifty years of age. For survey purposes, boundaries will likely have to be amended to exclude areas with poor integrity, buildings outside the area's period of significance, or incompatible infill. Additional survey yielding comprehensive coverage of these areas should be undertaken after the high priority neighborhoods.

Low Priority: Edgeville, Guilford College, Hamilton Lakes, Hamtown, Jonesboro, Pomona Mill, Rankin

Low priority areas have poor integrity overall, although there may be numerous intact individual buildings or very small groupings scattered throughout. These areas have very little potential to qualify for the National Register as districts. Survey undertaken to date adequately documents these neighborhoods. Additional large-scale survey efforts are not merited at this time, although individually significant buildings should be identified and evaluated for National Register and Local Landmark eligibility.

4.1 Demolitions

During fieldwork it was noted that 145 properties recorded in 1989-1990 have been demolished since then. Demolished properties were concentrated in Asheboro Street/South Greensboro, Hamtown, Guilford College, Pomona Mill, Bessemer, Jonesboro and McAdoo Heights. A list of demolished buildings is attached as Appendix D. The majority of demolitions are individual properties within neighborhoods. However, the large-scale removal of blocks of properties did occur in Guilford College, McAdoo Heights, Pomona Mill and Bessemer, often for new commercial development.

4.2 Study List Properties

The Study List is a preliminary review of the historic significance of a property with an eye toward National Register eligibility. Properties placed on the Study List are not automatically eligible for listing in the National Register of Historic Places. The Study List acknowledges the potential significance of properties and districts and recognizes the need for further study to determine the appropriate context.

As a result of the work completed in Phases I-a and I-b of the survey update five individual properties and six districts are recommended for placement on the Study List. Because the survey was not comprehensive in nature, no boundaries are proposed for the study list districts.

Individual Properties

1207 Lakewood Avenue, Hamilton Lakes 104 Kemp Road West, Hamilton Lakes Dealus Ballinger Farm, 5908 Ballinger Road, Guilford College Coble Farm, 6010 West Friendly Avenue, Guilford College Dr. McCracken House, 523 College Road, Guilford College

Districts

Lake Daniel
Latham Park
Starmount
Sunset Hills/College Park
West Market Terrace/Westerwood
White Oak/Revolution/Proximity

5.0 Suggestions for Phase II

As mentioned in section 1.0, the City has been awarded a matching grant to fund Phase II of the survey update. Phases I-a and I-b have completed the update of approximately 2,650 survey files. No additional previously recorded neighborhoods have been identified for survey update at this time.

The City should determine the course and scope of the next phase of the survey update based on their planning needs and public sentiment. Prior to beginning any subsequent phases of the survey update, the City, in conjunction with the HPO, should carefully evaluate the utility of the information collected in Phases I-a and I-b.

Below are possible scopes for Phase II.

Option 1: Survey and develop a context for mid-twentieth-century Greensboro

Option 2: Complete the survey of high priority neighborhoods identified in Phases I-a and I-b.

Option 3: Select one or two high priority neighborhoods for completion of the survey and prepare National Register nominations for these areas.

8

5.1 Suggestions for Future Survey Themes

During the course of the Phase I-b survey, building trends particular to Greensboro were noted that may constitute important historical and architectural themes and could be studied as stand-alone survey projects.

Mid-Twentieth-Century Greensboro

There are two interesting elements associated with mid-twentieth-century Greensboro: Modern Architecture and the Civil Rights Movement. At the heart of the modern architecture movement in Greensboro was architect Edward Loewenstein. The work of Loewenstein and other buildings that are representative of the city's modern movement are worthy of further research. Many significant events associated with the Civil Rights Movement occurred in Greensboro in the mid-twentieth century. While the February 1, 1965 Woolworth's sit-in is the most recognized event, what followed was extremely significant at a local and, potentially, statewide level. The buildings associated with these events and the houses and offices of the individuals that led them are also worthy of further study.

Greensboro Mill Villages

Late-nineteenth- and early-twentieth-century Greensboro was dominated by textile mills. The mills and mill villages once common are quickly disappearing. The residential portions of many mill villages remain, but their pivotal industrial structures are often gone and the degree of alteration of what remains in these villages varies widely. A comprehensive study of what has been lost and what remains – some of which is provided through this survey – should be undertaken. The findings of this survey could be used to identify new National Register districts, or expansions of existing districts, to highlight what remains of this part of Greensboro's history.

Rural Farmsteads in Greensboro and Guilford County

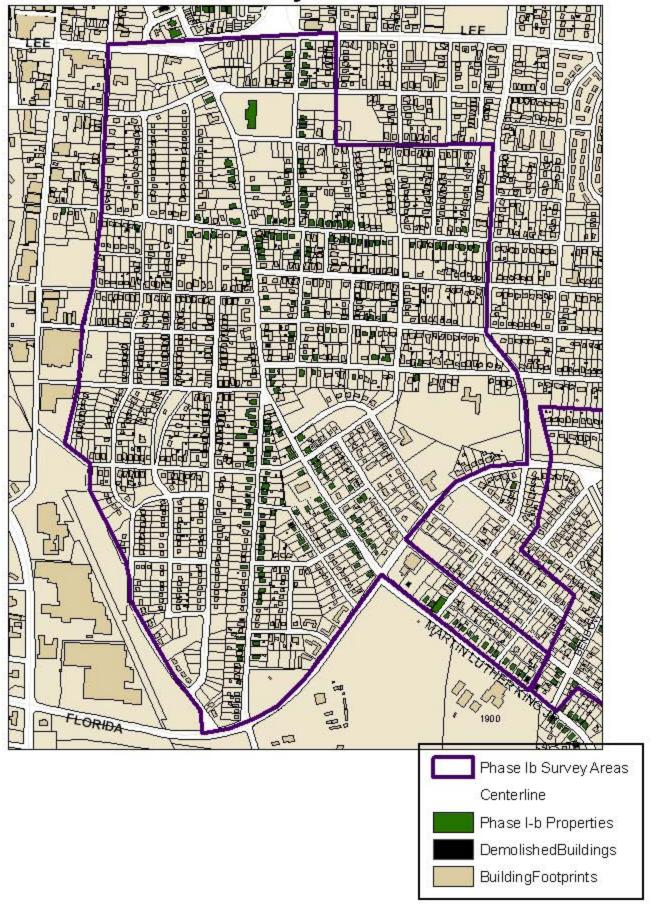
In Phase I-b, only one survey neighborhood, Guilford College, contained rural farmsteads. Twenty-one properties were surveyed during the 1989-1990 survey in Guilford College, each on an individual form. Only six of those properties remain. The majority of the fifteen demolished properties have been replaced by commercial development and new residential subdivisions. The rapid growth of the Triad region, and the expansion of urban development into rural areas, is significantly changing the landscape of the city's perimeter. Potentially a joint project between the City of Greensboro and Guilford County, a survey of rural farmsteads should be conducted to identify what remains and develop a context for evaluating rural farmsteads in the region.

6.0 Thanks and Acknowledgements

There are several people who merit special thanks for their help with this project. Todd Hayes with the City's GIS Department developed the tablet based ArcView application for recording sites in the field. This method of data collection was a pivotal development in how urban surveys are conducted. He also deserves thanks for his technical support and continuing flexibility and patience throughout the project. Mike Cowhig, Community Planner, served as the local project contact and

was involved with all its aspects, particularly coordinating in-kind staff support. Stefan-leih Geary, Preservation Planner, entered all the data in the database for Phase I-a and research support. Von Patrick, also with the City, undertook the tedious task of photocopying hundreds of HPO survey files in Raleigh for the surveyors' use in the field. As the project supervisor, Claudia Brown, HPO, guided the project from start to finish and provided guidance on survey themes, process and timelines. Michael Southern of the HPO provided continuing direction and advice relating to the database and other issues of a technical nature. Jessica Dockery, HPO, reviewed each section of the survey database as it was submitted, providing oversight and technical review. Chandrea Burch, HPO, also deserves special thanks for her assistance with file numbering and identification.

Asheboro Street/South Greensboro Survey Area



7.0 Neighborhood Synopses

ASHEBORO STREET / SOUTH GREENSBORO

Approximate number of properties recorded during Phase I-b: 259 (including 42 demolitions)

Location: The Asheboro Street/South Greensboro area encompasses sixty-three blocks and is approximately bounded by Lee Street to the north, Martin Street to the east, Florida Street to the south, and Arlington Street to the west. It is located immediately south of downtown Greensboro.

History: The Asheboro Street/South Greensboro neighborhood saw its earliest development as the African-American suburb of Warnersville in the 1860s. Virtually all of Warnersville has been demolished, first by the development of white neighborhoods that began in the area in the 1870s, and later through urban renewal. The only extant resource from Warnersville is the Union Cemetery (NR), a municipal African-American cemetery located in the 900 block of South Elm Street.

Pre-1920s development in the Asheboro Street/South Greensboro area was focused primarily on Asheboro Street, now Martin Luther King Jr. Drive, with a few structures also located on Arlington Street and East McCulloch Street. The platted subdivision-style development that was occurring in other Greensboro suburbs in the early twentieth century did not begin in this area until 1919 when Charles Hudson developed the Arlington Park subdivision between Arlington and Asheboro streets and south of East McCulloch Street. The Arlington Street subdivision was the only successful subdivision in the neighborhood. The remaining houses were built individually or speculatively without filing a plat.

The number of structures in the Asheboro Street/South Greensboro neighborhood decreased in the mid-twentieth century. This was largely due to the expansion of industrial uses and urban renewal projects in the northern and eastern portions of the neighborhood. Today the neighborhood appears to be in a state of transition as the growth and revitalization of downtown Greensboro spreads south into the neighborhood.

General Description: The Asheboro Street/South Greensboro area is laid out on a grid street plan with a main corridor, Martin Luther King Jr. Drive, bisecting the survey area from north to south. The National Register-listed South Greensboro Historic District is located in the northern section of the survey area stretching east from Martin Luther King, Jr. Drive to Reid Street and south from Gorrell Street to Andrew Street. While not included in the scope of work for Phase 1-b, properties in the National Register District were updated due to mutual miscommunication between Circa and City staff.

Many of the original granite curbs remain in place and a mature tree canopy still exists throughout much of the neighborhood. The eastern portion of the

neighborhood along South Elm Street between Lee Street and South Eugene has seen the most alteration as there are many vacant lots and no mature tree cover. This is due, in part, to the urban renewal projects of the mid twentieth century that cleared a number of lots in the area, severely changing the landscape. There has also been some demolition and modern development in small concentrations along Martin Luther King Jr. Drive.

Houses in the northern portion of the neighborhood and along Martin Luther King, Jr. Drive sit on larger lots and originally sat further back from the road before it was widened for the addition of bus lanes, turn lanes and streetscape improvements over the last decade. The remaining lots in the neighborhood are smaller in size with houses set in close proximity to the road and one another. Craftsman bungalows are the dominant style in the neighborhood and are present throughout. Martin Luther King Jr. Drive also maintains a substantial number of Victorian-era structures, indicative of the area's late nineteenth-century development. Also present, but in small numbers are Minimal Traditional, Colonial Revival, Cape Cod, Foursquare and Period Cottage dwellings.

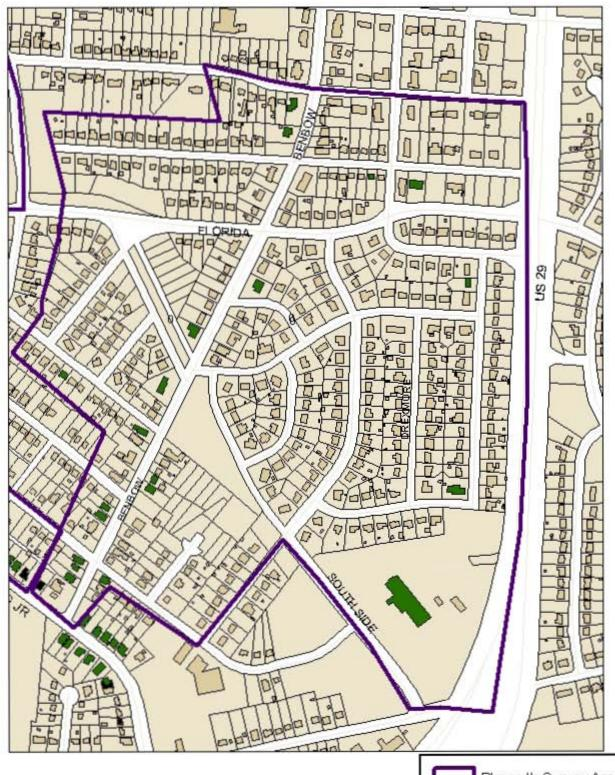
The Asheboro Street/South Greensboro neighborhood also maintains three pivotal non-residential structures: Southside Hose Co. No. 4, (former) Asheboro Street Friends Church, and David. B. Caldwell School. Located within two blocks of one another at the north end of the neighborhood, these properties signify the size and complexity of this community in the early twentieth century. These properties maintain high degrees of integrity and are rare surviving examples of early-twentieth-century types once found throughout the city.

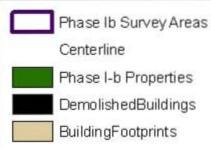
A noteworthy number of demolitions, forty-two, have occurred in the Asheboro Street/South Greensboro neighborhood since the 1989-1990 survey. While part of this number can be attributed to modern development, more noticeable is the deterioration of properties into condemnation. The latter trend is prevalent in all areas of the neighborhood and notices of condemnation were present on several surveyed properties.

Recommendations for Future Survey Work: High priority

A comprehensive survey of the Asheboro Street/South Greensboro area outside the South Greensboro Historic District should be completed in the near future, before further losses occur. The area identified in 1998 for addition to the South Greensboro National Register Historic District should be re-examined for appropriate boundaries and comprehensively documented.

Benbow Road Survey Area





BENBOW ROAD

Approximate number of properties recorded during Phase I-b: 21

Location: The Benbow Road survey area is located in southeast Greensboro and covers twenty-three blocks. Centered on the intersection of South Benbow Road and East Florida Street, the survey area stretches north to Stephens Street, east to O'Henry Boulevard, south to Martin Luther King, Jr. Drive, and west to Bennett Street.

History: Based on current and historical maps of the area, as well as local histories, the Benbow Road area appears to contain two neighborhoods: Clinton Hills to the south of Florida Street and Stephens Street to the north. There are also some references to the area as South Benbow Park. Based on the building inventory, construction began in this area in the early-twentieth century as an outgrowth of the Asheboro Street and South Greensboro neighborhoods which border Benbow Road on the west and south.

A later phase of development, occurring in the mid-twentieth century, is also present in the Benbow Road survey area. This development occurred off the main streets of Benbow and Florida, spreading from that intersection in all directions. In the southeast quadrant, between New Castle and South Side Drive, the landscape suggests a platted subdivision, but no record of that plat could be identified through this project.

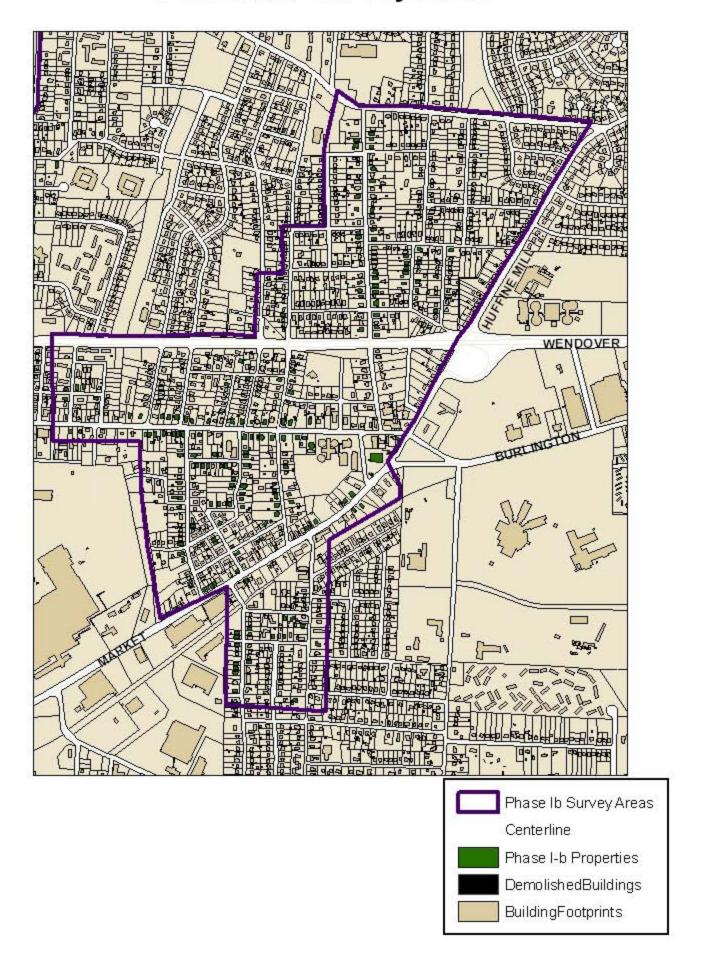
General Description: The majority of the Benbow Road survey area is laid out on a grid street plan. Houses are located in close proximity to one another and are only slightly set back from the road. Sidewalks are present only on Benbow Road. The exception to this landscape is in the southeast quadrant of the survey area between New Castle and South Side where the streets are curvilinear and houses are set on larger lots and placed farther back from the road. This section is bordered on the south by the Benbow Road Park, a three-acre park owned by the City of Greensboro.

The survey area is almost exclusively residential. Kindred Hospital, located at the end of South Side Drive, is the only non-residential structure. The early structures, located along Benbow Road, are frame or brick Craftsman bungalow or Cape Cod dwellings. The mid-twentieth-century structures are Ranches in a variety of sizes and split-level dwellings.

Recommendations for Future Survey Work: Medium priority

The Benbow Road survey area does not have enough integrity in terms of individual properties or a concentration of historic structures to merit National Register listing as a district. Interesting mid-twentieth-century properties, such as Kindred Hospital, the residences at 1810 and 1900 South Benbow Road, and 2219 Lakeland Drive, should be investigated individually. A comprehensive survey of the Benbow Road area is not recommended.

Bessemer Survey Area



BESSEMER

Approximate number of properties recorded during Phase I-b: 171 (including 15 demolitions)

Location: The Bessemer neighborhood is approximately two miles northeast of downtown Greensboro and is bounded by Phillips Avenue on the north, Huffine Mill Road to the east, Market Street to the south and North English Street to the west, taking in fifty-three blocks.

History: Prior to the twentieth century the Bessemer neighborhood was a rural area with small farms outside of Greensboro. The Bessemer Truck Farm was founded ca. 1900 and was the first commercial activity in the area. Residential subdivisions came to the area in the early twentieth century when Bessemer Highland (1918), White Oak Grove (1918), Bessemer Heights (1923), Bessemer Park (1927), and South Bessemer (1927) were platted. These neighborhoods housed workers from the neighboring mills, as well as white- and blue-collar workers employed by businesses both in the immediate area and in Greensboro. The housing stock indicates that little development occurred in the area after World War II. Bessemer was annexed into the city in 1957.

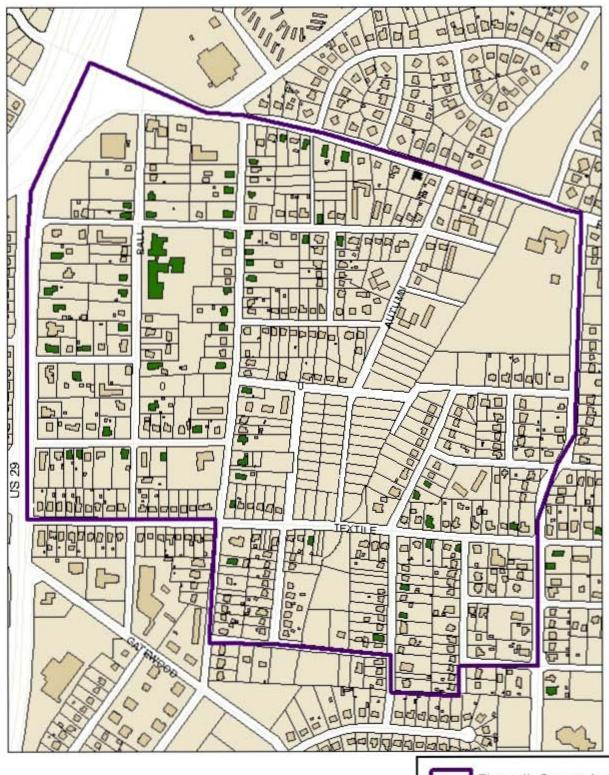
General Description: Bessemer is one of the largest surveyed areas in Phase I-b. The survey area encompasses approximately 938 parcels; 171 were recorded. Very few surveyed properties date to the late nineteenth century, but those that do, such as the two-story triple-A dwelling at 3501 Sunnycrest Avenue, represent the early rural way of life in the area. The majority of structures in Bessemer were built in the 1920s and 1930s and are predominantly residential. The few non-residential structures, including churches and the remnants of the neighborhood's commercial districts, are located on the main thoroughfares of East Bessemer Avenue and East Market Street.

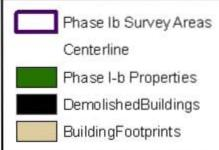
Like other areas surveyed in northeast Greensboro, the majority of structures in Bessemer are Craftsman bungalows. Most are common bungalow forms with front or side gable roofs, exposed rafter tails, bracketed eaves, and porches. There are also some more highly styled examples, such as the house at 3009 East Bessemer Avenue, a two-story brick residence with a low-pitch, multiple hipped roof, flat roof porch and multi-light entry door with transom and wide sidelights. In addition to bungalows there are Period Cottages, Minimal Traditional houses, and vernacular dwellings with elements of the Queen-Anne and Colonial Revival styles. In comparison to neighboring Edgeville and Jonesboro, the houses in Bessemer are more substantial in size and are set on larger lots with a more mature tree canopy.

Recommendations for Future Survey Work: Medium Priority.

Bessemer is a large and significant early-twentieth-century neighborhood in northeast Greensboro. It retains a wide variety of bungalows in many forms and finishes and maintains a handful of its community buildings. Given its size, there may be pockets where properties exist with a high degree of integrity in sufficient concentration to merit National Register nomination. Due to the amount of alteration in the neighborhood and the eleven demolitions since the 1989-1990 survey, it is difficult to identify these areas without a more thorough survey. The remainder of the Bessemer neighborhood, not recorded in the 1989-1990 survey or updated as part of this project, is recommended for additional survey.

Edgeville Survey Area





EDGEVILLE

Approximate number of properties recorded during Phase I-b: 65 (including 4 demolitions)

Location: The Edgeville neighborhood is located approximately two miles northeast of downtown Greensboro, covers twenty-six blocks, and is bounded by Gatewood Avenue on the south, North English Street to the east, Phillips Avenue to the north and North O'Henry Boulevard to the west.

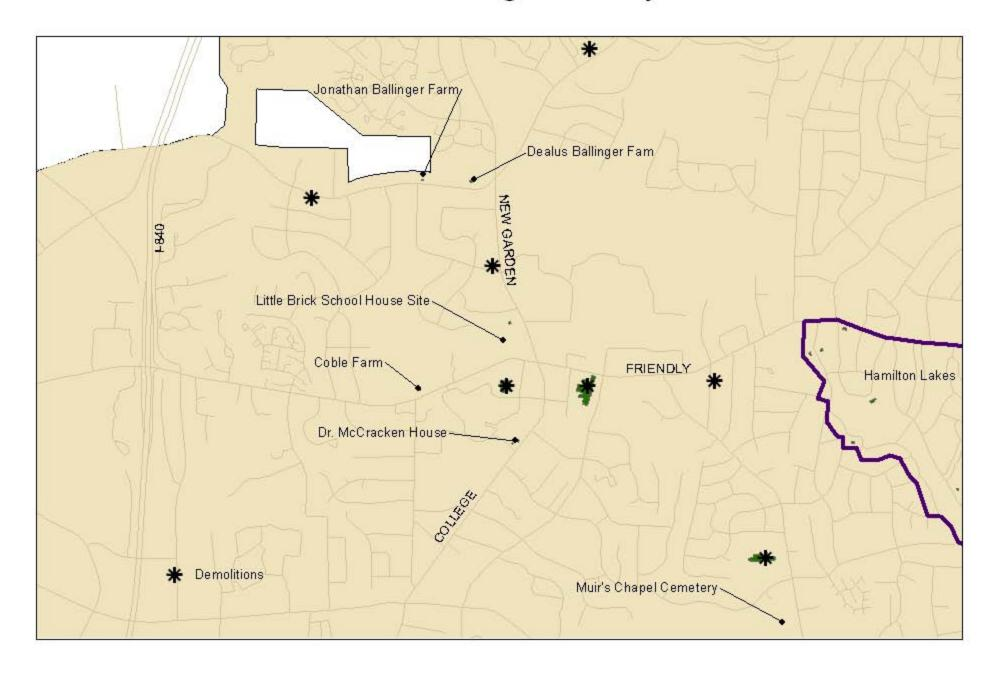
History: Platted in 1902 by the Southern Land and Trust Company, Edgeville was sandwiched between the mills and mill villages of northeast Greensboro and the community of Bessemer. Development in the neighborhood began slowly, with the majority of structures built in the 1920s. Edgeville was a working class neighborhood occupied predominantly by employees of the surrounding mills. The area was incorporated into the Greensboro city limits by 1935. During World War II Basic Training Camp-10 operated on a large tract south of Edgeville. A handful of Minimal Traditional and Period Cottage dwellings in the neighborhood date from that period.

General Description: The simple frame dwellings of Edgeville are set out on a grid street plan. Original granite curbing has been replaced with concrete and there are few sidewalks. A mature tree canopy exists in parts of the neighborhood, but there are also large tracts where there is no overhead vegetation. The simple finish of the housing in Edgeville reflects its working class roots. The houses are plainly finished frame structures, predominantly bungalows. A few nineteenth- and twentieth-century vernacular dwellings from the early development of the neighborhood still stand, as do a handful of Minimal Traditional and Period Cottage structures. Some new prefabricated dwellings are present in the neighborhood.

Recommendations for Future Survey Work: Low Priority.

Edgeville is a low priority for further survey work. The majority of extant structures have been altered and many properties are not being well maintained. More significant is the loss of Edgeville's community buildings, the Edgeville School and commercial structures such as the Edgeville Grocery, which anchored the community. National Register eligibility is unlikely. The remainder of the Edgeville neighborhood, not recorded in the 1989 - 1990 survey or updated as part of this project, is not recommended for additional survey.

Guilford College Survey Area



GUILFORD COLLEGE

Approximate number of properties recorded during Phase I-b: 21 (including 15 demolitions)

Location: The Guilford College area is located in the far northwest section of Greensboro, approximately six miles from downtown Greensboro. This survey area is anchored by Guilford College in the eastern portion of the survey area, at the intersection of Guilford College Road and West Friendly Avenue, but stretches as far north as Joseph Bryan Boulevard, east to Muir's Chapel Road, south to West Market Street and west to the airport.

History: The Guilford College area was settled by Quakers in the mid-1700s and named New Garden. In 1754 the New Garden Friends meeting house (no longer extant) was erected near the modern intersection of West Friendly Avenue and New Garden Road. This was the heart of the New Garden community. Guilford College was established on the northeast side of this intersection in 1837 as the New Garden Boarding School. Later, in 1888, the school became Guilford College, a four-year liberal arts institution that remains at this site today. The Guilford College area was a rural agricultural community from its founding in the mid-eighteenth century until the late twentieth century. In recent years modern residential development has expended into the Guilford College area, removing old farms and replacing many of them with modern subdivisions and commercial strip malls. The entire Guilford College campus is listed in the National Register of Historic Places as a district, and just to the southeast on West Friendly Avenue, the ca. 1925 Italian-Renaissance-style Kimrey-Haworth House is individually listed.

General Description: The Guilford College area no longer reads as the rural agricultural community that existed for more than 200 years. Modern development, caused by the growth of the college and the city of Greensboro has significantly altered the landscape. Of the twenty-one properties identified for survey in this area, only six remain. Some of the fifteen properties have been demolished with no new development on the site while others have been replaced with residential subdivisions and commercial development.

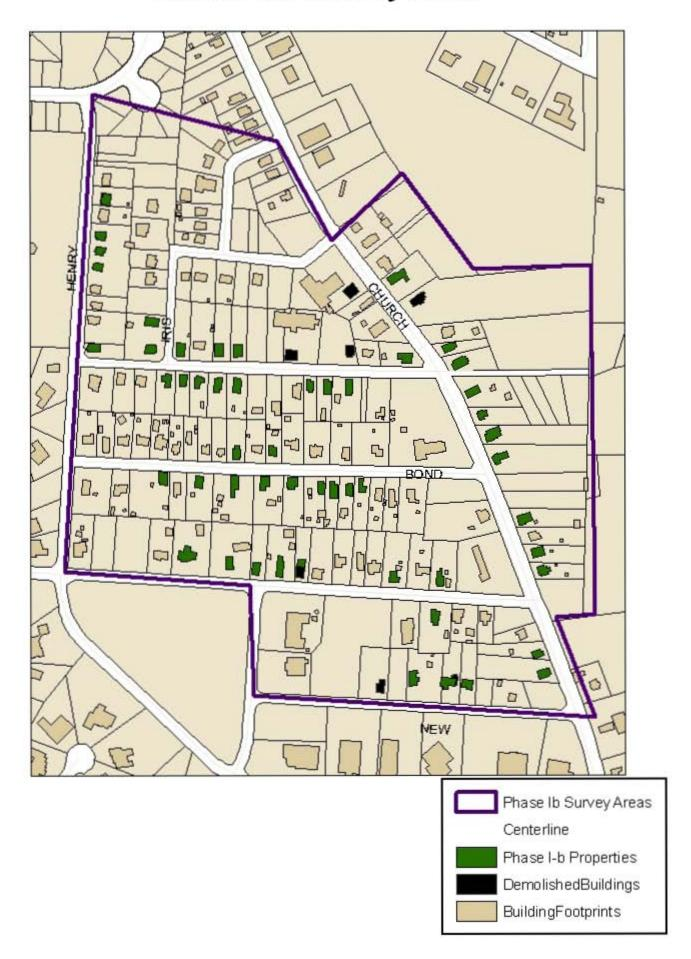
All of the properties surveyed in Guilford College are nineteenth- and twentieth-century two-story vernacular dwellings. Four of the six retain some of their original outbuildings, and only one, the Coble Farm, appears to have any active farming or agricultural use occurring on site. All properties have some level of alteration including vinyl siding, replacement windows or doors, rear additions and porch alterations.

Recommendations for Future Survey Work: Low Priority.

The Guilford College area is the only part of Greensboro surveyed through this project that retains farms that maintain some of their rural landscape. However, modern development in the area negates any potential for a rural historic district. This area has been surveyed twice in the last two decades: as part of the 1989-

1990 survey and as part of a North Carolina Department of Transportation project that involved the construction of the Northwest Greensboro Loop in 1991. The evaluation of the extant properties for individual eligibility was completed during the NCDOT project; none of the extant properties surveyed through Phase I-b were determined individually eligible for listing in the National Register in 1991. In the interest of preserving what is left of the area's historic resources, attention should be paid to the following properties as they appear potentially eligible individually for the National Register and local designation: Dealus Ballinger Farm, 5908 Ballinger Road; Coble Farm, 6010 West Friendly Avenue; and Dr. McCracken House, 523 College Road. No additional survey is recommended.

Hamtown Survey Area



HAMTOWN

Approximate number of properties recorded during Phase I-b: 62 (including 17 demolitions)

Location: The Hamtown neighborhood is three miles due north of downtown Greensboro and is bounded by North Church Street on the north and east, New Street to the south, Rankin and Henry Streets to the west. The neighborhood encompasses eight blocks.

History: Hamtown was developed by, and named for, grocer Jason Ham. A 1925 map of the city shows Hamtown just north of the city limits. Because the neighborhood was not incorporated into the city limits until 1957, when residents began to be listed in Greensboro city directories, little is known about its early inhabitants. Based on the architecture and era of construction, Hamtown likely developed around the expanding northeast Greensboro mills and served as housing for mill workers and the trades that supported them, much like Rankin and Edgeville.

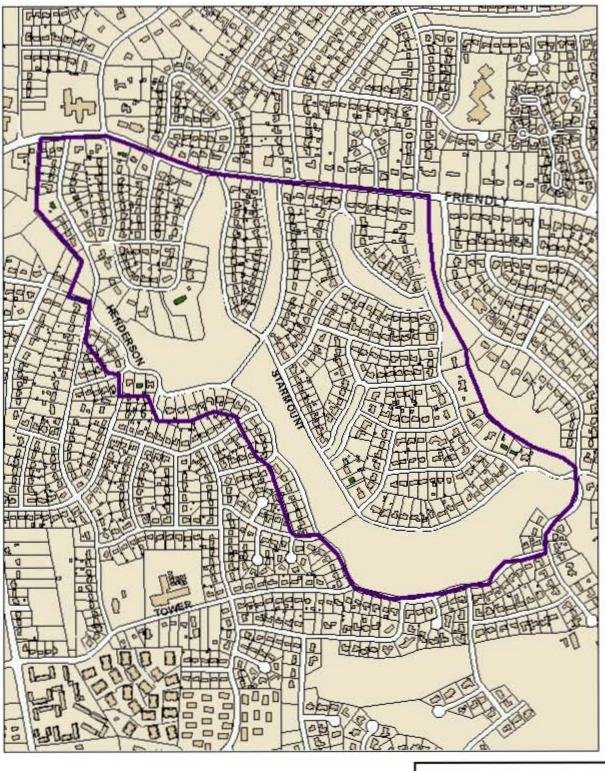
General Description: The majority of structures in Hamtown are located on Charles, Bond, Fields and New streets, all of which run west from North Church Street. Like Edgeville and Rankin, the neighborhood contains mostly bungalows. Hamtown also has a number of plain frame dwellings with no stylistic associations. The most common alteration to structures in the neighborhood is the addition of synthetic siding as well as the replacement of original windows. A unique property in the neighborhood, and rare in the scope of the update as well, is the Rustic Revival dwelling at 2805 North Church Street.

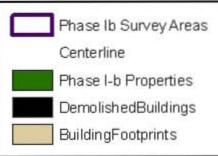
Hamtown is bordered on the west by Henry Street Park, which provides a natural buffer for the new development on North Elm Street and along the north shore of Buffalo Lake which can be seen though the park. Substantial commercial and office development is spreading north into Hamtown from the intersection of Church and Cone streets. This development is altering the landscape with the clearing of trees for large parking lots and the widening of Church Street to accommodate this growth. The impacts of this growth in the neighborhood can be seen in the high rate of demolition. Since the 1989-1990 survey 17 of the 62 surveyed properties, more than 27 percent, have been demolished.

Recommendations for Future Survey Work: Low Priority.

The remainder of the Hamtown neighborhood, not recorded in the 1989-1990 survey or updated as part of this project, is not recommended for additional survey. The property types in the neighborhood are common forms and styles and the amount of demolition has affected the overall integrity of the neighborhood.

Hamilton Lakes Survey Area





HAMILTON LAKES

Approximate number of properties recorded during Phase I-b: 10

Location: Hamilton Lakes is located in west Greensboro. It is bounded on the north by West Friendly Avenue, on the west and south by Henderson Road and by East Kemp Road to the east, encompassing eighteen blocks.

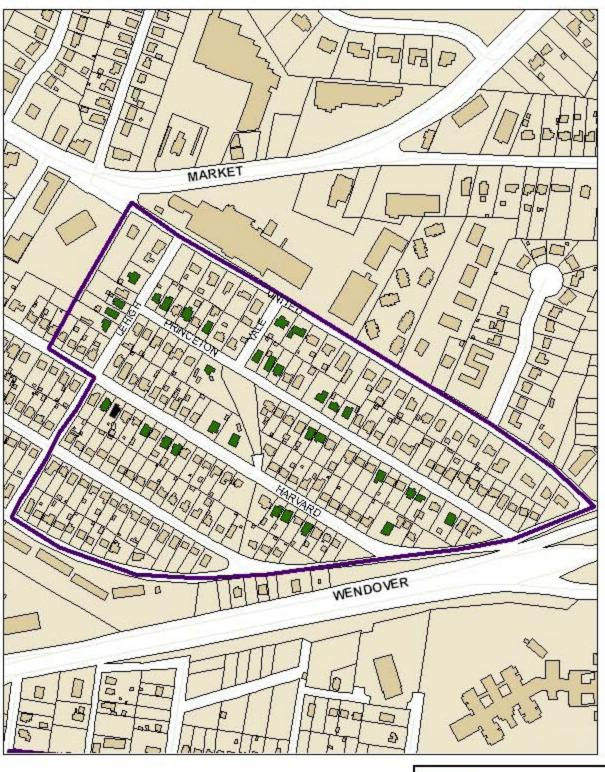
History: Hamilton Lakes was incorporated as a discreet town in the mid-1920s by Alfred M. Scales, a developer of Irving Park, who named himself mayor. In addition to lots and streets, a golf course and two lakes, Hamilton Lake and Lake Euphemia were also part of Scales' plan for the community but only a handful of houses were built during Scales' era of development. Hamilton Lakes' hundreds of acres were sold to Mr. and Mrs. Edward Benjamin after World War II, who would go on to develop neighboring Starmount. Hamilton Lakes was incorporated into the City of Greensboro in 1957.

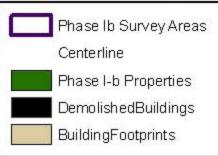
General Description: Hamilton Lakes is laid out on curvilinear streets which line Hamilton Lake and Lake Euphemia. Only ten properties in the neighborhood were built prior to 1965 and, therefore, surveyed as part of Phase I-b. The most significant structure in Hamilton Lakes is the massive Neoclassical Revival-style house Scales built for himself at 1207 Lakewood Avenue. The majority of houses in Hamilton Lakes are substantial in size, stately in design and set well back from the road on large wooded lots. The exception to this is the northwestern corner of the neighborhood near the intersection of West Friendly Avenue and Muirs Chapel Road where the houses are smaller and without stylistic association. The majority of the neighborhood post-dates the era covered by the Phase I-b survey.

Recommendations for Future Survey Work: Medium priority

While the surveyed properties are intact and retain a good degree of integrity, there is not enough density of historic properties in the neighborhood to merit National Register listing as a district. The remainder of the Hamilton Lakes neighborhood, not recorded in the 1989-1990 survey or updated as part of this project, should be considered for survey in approximately ten years when the majority of the properties will be approaching fifty years old and the context of mid- to late-twentieth-century architecture and planning in Greensboro is better understood. Individual properties located at 1207 Lakewood Drive and 104 Kemp Road West are recommended for further survey and evaluation for potential National Register and Local Landmark eligibility.

Highland Park West Survey Area





HIGHLAND PARK WEST

Approximate number of properties recorded during Phase I-b: 34 (including 1 demolition)

Location: Highland Park West is located on six blocks approximately four miles west of downtown Greensboro. It is bounded by West Market Street to the north, United Street to the east, Wendover Avenue to the south, and South Westgate Drive to the west.

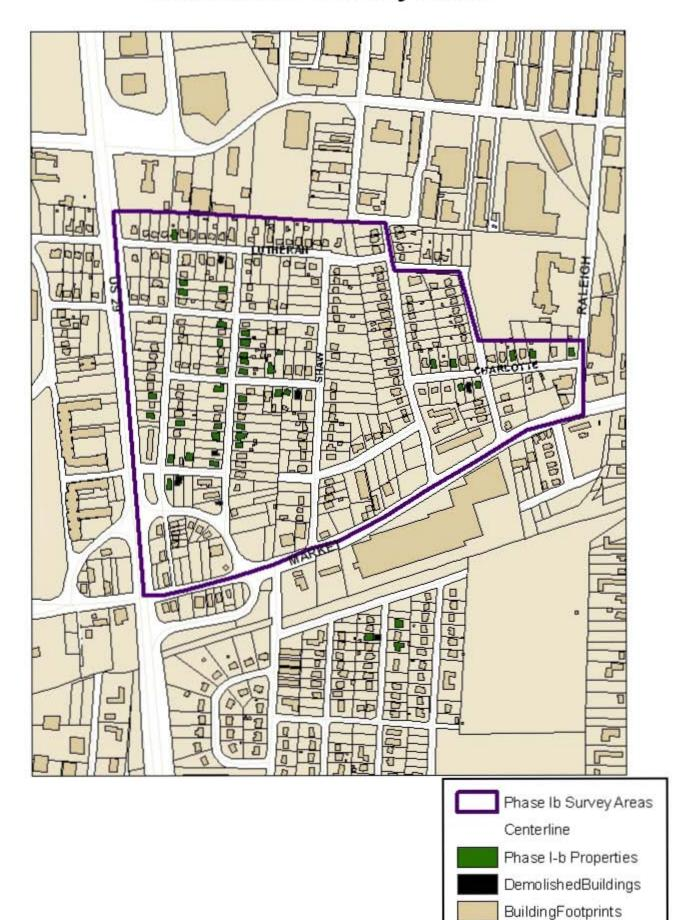
History: Greensboro's First Realty and Loan Company platted Highland Park West in 1926. The neighborhood developed along with the neighboring areas of College Park and Lindley Park. Residents of Highland Park West worked in surrounding industries including the Pomona Terra Cotta Company, Pomona Cotton Mill and the Mock, Judson, Voehringer Hosiery Mill. The majority of houses built in the neighborhood date to the 1920s and 1930s. While College Park and Lindley Park were annexed in 1923, Highland Park West did not come into the Greensboro city limits until 1956.

General Description: Highland Park West is laid out on a diagonal grid street plan with the majority of houses located on the northwest/southeast spines of United Street, Harvard Avenue and Princeton Avenue. The majority of houses surveyed are late 1920s to 1930s Craftsman bungalows, Period Cottages and Minimal Traditional dwellings. Of the 34 properties surveyed in Phase I-b only one (4327 Harvard Avenue) was demolished. The majority of properties are finished in brick. Common alterations include replacement windows, doors, porch supports and railings.

Recommendations for Future Survey Work: Medium priority

While Highland Park West is an extant example of an early twentieth-century subdivision in Greensboro, less than fifty percent of the surveyed properties in the neighborhood retain a high degree of integrity. Furthermore, the expansion of Wendover Avenue effectively separates Highland Park West from College Park and Lindley Park with which it shared a historic association. National Register eligibility as a district is unlikely. The remainder of the Highland Park West neighborhood, not recorded in the 1989-1990 survey or updated as part of this project, is not recommended for additional survey.

Jonesboro Survey Area



JONESBORO

Approximate number of properties recorded during Phase I-b: 50 (including 17 demolitions)

Location: The Jonesboro neighborhood is located in east Greensboro, east of North Carolina A&T University. Spread out over seventeen blocks, It is bounded by Sullivan Street to the north, North English Street to the east, East Market Street to the south and O'Henry Boulevard to the west.

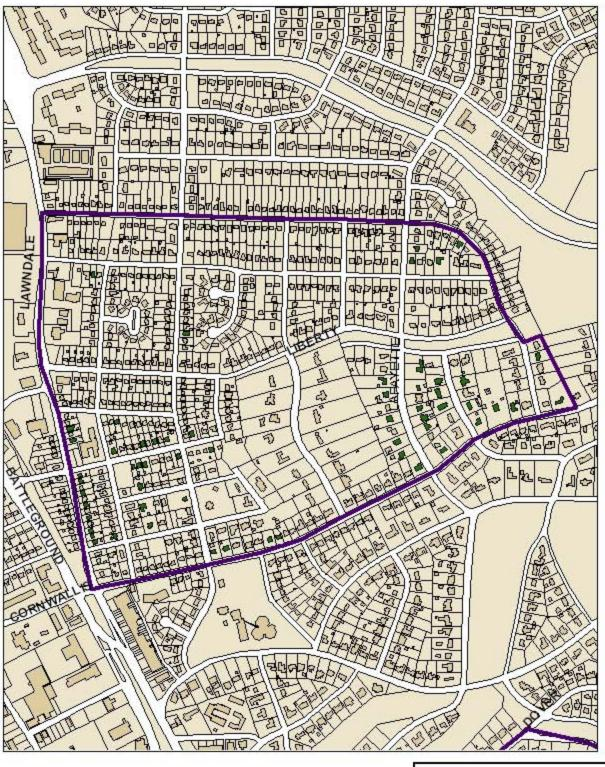
History: The area surveyed as Jonesboro comprises three separate neighborhoods of Scott Park, College Heights and East Side Park. The development of Jonesboro followed the establishment of North Carolina A&T University in 1893, then the Agricultural and Mechanical College for the Colored Race. Both Scott Park and College Heights were platted in 1918–Scott Park by the J.E. Latham Company and College Heights by Real Estate and Trust of Greensboro. East Side Park was platted earlier, in 1907, by the Central Securities Company. All three subdivisions were annexed into the city in 1923.

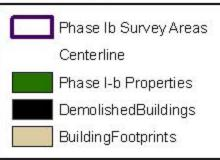
General Description: The Jonesboro neighborhood flanks East Market Street between O'Henry Boulevard and North English Street. North of East Market are Scott Park and College Heights; East Side Park is south of East Market. There is no obvious difference between the three. Each is made up of modest one-story, frame dwellings, primarily bungalows, simply finished with varying levels of alteration. Common alterations include replacement windows and doors and the addition of vinyl or aluminum siding. Of the fifyt properties recorded in 1989-1990, seventeen properties have been demolished.

Recommendations for Future Survey Work: Low priority

Jonesboro has seen a significant amount of demolition and alteration. Only one of the fifty surveyed properties retains a high degree of integrity. The remainder of the Jonesboro neighborhood, not recorded in the 1989-1990 survey or updated as part of this project, is not recommended for additional survey.

Kirkwood/Browntown Survey Area





KIRKWOOD and BROWNTOWN

Approximate number of properties recorded during Phase I-b: 58

Location: The Kirkwood and Browntown neighborhoods are located approximately two miles northwest of downtown Greensboro. They are bounded by West Cone Boulevard to the north, North Elm Street to the east, West Cornwallis to the south and Battleground Avenue to the west, encompassing approximately thirty blocks. While there are no definitive maps of what defines each area, it appears that the area south of Liberty Street is Browntown, and Kirkwood extends north of Liberty Drive to Cone Boulevard.

History: Prior to the mid-1920s the Kirkwood and Browntown areas were a farm owned by David Kirkpatrick. In the 1928 city directory C.C. Hudson is listed as the president of Kirkwood, Inc., a new subdivision platted on the site. The Depression and World War II must have affected construction in Kirkwood because the majority of houses in the neighborhood date from the mid- to late-twentieth century. The area south of Liberty Street took on the name Browntown when it was developed and marketed by the Brown Realty Company, the first realty company in Greensboro, established by Jack R. Brown in 1949. Modern development is occurring throughout in both the construction of large additions on some of the area's historic properties (see for example 2317 Kirkpatrick Place) and the frequency of tear-downs and new construction.

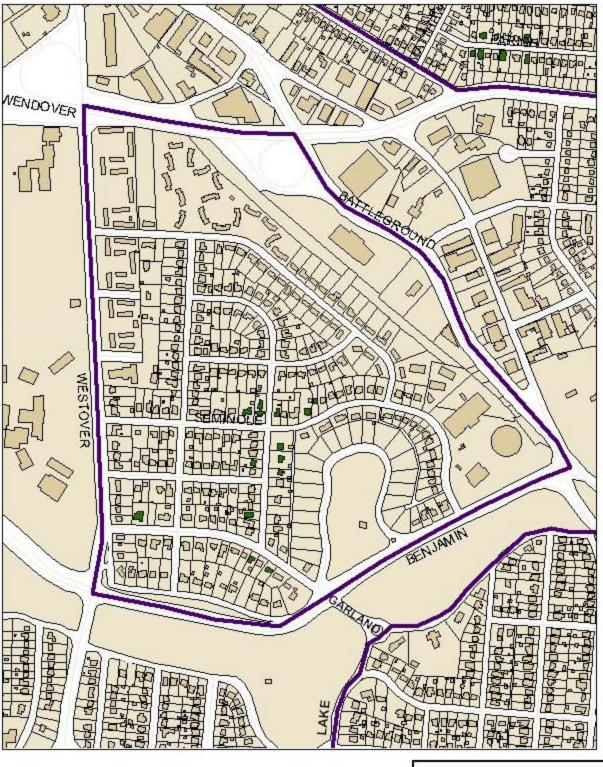
General Description: The Kirkwood and Browntown neighborhoods are more densely populated, with smaller houses on smaller lots, in the western portions of the survey area, along Lawndale Drive and Battleground Avenue. This trend continues throughout Kirkwood with mid- to late-twentieth century tract houses on narrow lots with deep front yards. In the Browntown area, south of Liberty Street along Kirkpatrick and Lafayette, lots and houses are substantially larger and more finely finished, particularly on Kirkpatrick. This is likely due to its proximity to Irving Park just south of West Cornwallis Drive.

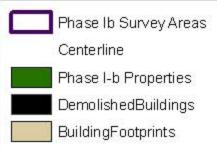
The earliest structures in Kirkwood and Browntown are located along the western and southern boundaries. Architectural styles and types common in both neighborhoods are Colonial Revival, Period Cottage, Cape Cod, Tudor Revival and Foursquare. Ubiquitous in almost all of the survey areas in Phase I-b, the Craftsman bungalow is noticeably absent here, likely due to the later dates of construction in Kirkwood and Browntown and perhaps the influence of the more formal styles seen nearby in Irving Park.

Recommendations for Future Survey Work: Medium Priority.

Kirkwood and Browntown have a sparse population of pre-1965 housing. In the areas where there is a sizeable collection of historic properties there is also a fair amount of alteration and modern infill. Comprehensive survey of the properties in Kirkwood and Browntown not included as part of phase I-b is not recommended.

Lake Daniel Survey Area





LAKE DANIEL

Approximate number of properties recorded during Phase I-b: 13

Location: The Lake Daniel neighborhood is just over a mile northwest of downtown Greensboro covering twelve blocks. It is bounded by Wendover Avenue to the north, Battleground Avenue to the east, Benjamin Parkway to the south and Westover Terrace to the west.

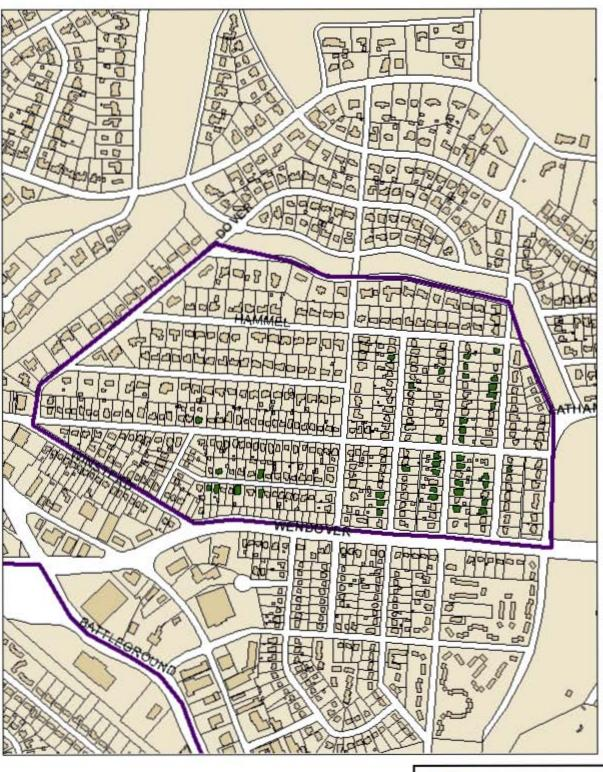
History: A plat of the Lake Daniel neighborhood, also referred to as Lake Daniel Park, was filed by Garland Daniel in 1926. The plat included a small manmade lake that now serves as a city reservoir and a park along North Buffalo Creek. The rapid construction that occurred in the neighboring communities of Westerwood and West Market Terrace did not reach Lake Daniel until after World War II.

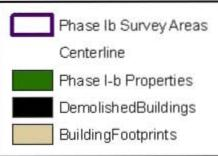
General Description: The Lake Daniel neighborhood is laid out on both a grid, in the western portion of the neighborhood, and on curvilinear streets, in the northeast portion of the neighborhood. The majority of the properties surveyed in Lake Daniel during Phase I-b retain a high degree of integrity. Intact Colonial Revival, Cape Cod and Period Cottage dwellings are set back from the road on sizeable lots with mature trees.

Recommendations for Future Survey Work: High priority

Lake Daniel merits more thorough documentation than was completed during Phase I-b. There are 365 properties within the neighborhood boundary, only thirteen of those properties (3.5%) were surveyed though this project. This neighborhood should be evaluated for National Register and local historic district eligibility, perhaps as one large district incorporating Latham Park to the east and the Westerwood and West Market Terrace neighborhoods to the south.

Latham Park Survey Area





LATHAM PARK

Approximate number of properties recorded during Phase I-b: 41

Location: Latham Park is located in north Greensboro. It is roughly bounded by Sunset Drive, Nottingham Road and Latham Road to the north, Church Street to the east, Wendover Avenue to the south and Battleground Avenue to the west, taking in fifteen blocks.

History: The J.E. Latham Company laid out the Latham Park subdivision in 1925 sandwiched between Irving Park to the north and Fisher Park to the south. The neighborhood is bisected from northeast to southwest by North Buffalo Creek. The area flanking the creek later became a city park, also named Latham Park, because it was too wet to be built upon. Few buildings were constructed in Latham Park between 1925 and the beginning of the Depression. In the late 1930s building in the area began to increase and the majority of buildings in the neighborhood date from the late 1930s into the 1940s.

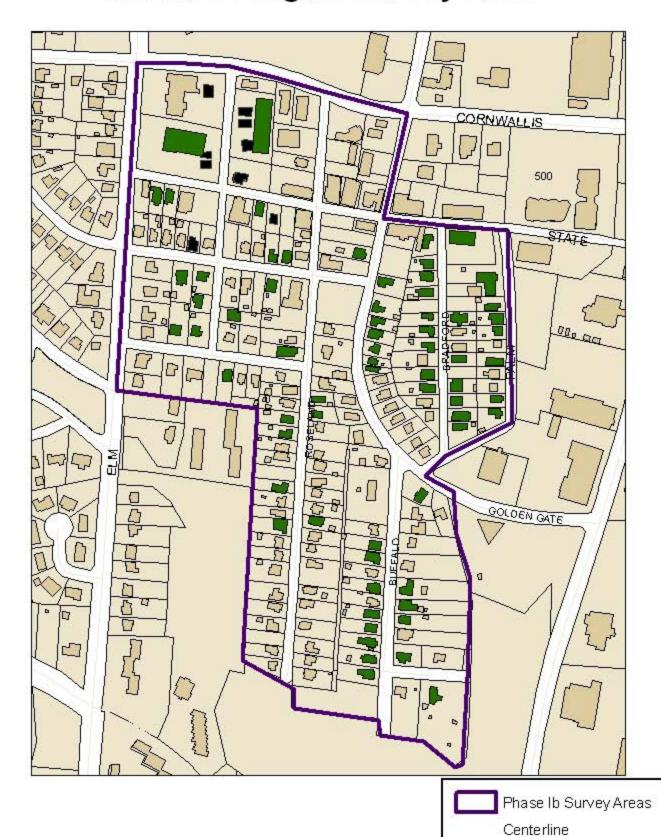
General Description: The most notable characteristic of Latham Park is its diversity of architectural styles. Craftsman, Cape Cod, Colonial Revival, Period Cottage, Tudor Revival and Minimal Traditional dwellings are all present in Latham Park. The majority of surveyed properties in the neighborhood retain a high degree of integrity. Streets are lined with original granite curbing and planting strips lie between the street and the sidewalk. Many properties have retaining walls along the sidewalk constructed of brick or rough-cut stone.

Present day Latham Park is smaller than the subdivision that was platted in 1925. The southeast corner of the neighborhood, between the park and the intersection of Church Street and Wendover Avenue, has been commercially developed with modern shopping centers, hotels and free-standing retail establishments.

Recommendations for Future Survey Work: High priority

The Latham Park neighborhood merits more thorough documentation than was completed during Phase I-b of this survey. This neighborhood should be evaluated for National Register and local historic district eligibility, perhaps as one large district incorporating the Lake Daniel, Westerwood and West Market Terrace neighborhoods located to the south and west.

McAdoo Heights Survey Area



Phase I-b Properties

DemolishedBuildings

BuildingFootprints

McADOO HEIGHTS

Approximate number of properties recorded during Phase I-b: 74 (including 11 demolitions)

Location: The McAdoo Heights neighborhood is in northeast Greensboro just west of the White Oak and Revolution textile mills. Laid out on fourteen blocks, it is bounded by North Elm Street to the west, Cornwallis Street to the north, Church Street to the east and North Buffalo Creek to the south.

History: Platted in 1905 and 1906 by William McAdoo, McAdoo Heights was a working class neighborhood that housed many of the workers from the nearby White Oak and Revolution Mills. The neighborhood also housed shop owners and employees of businesses in the area that supported the surrounding mills. McAdoo Heights was incorporated into the city limits in 1923. Unique to the neighborhood is the presence of a small commercial district composed of two-story brick structures that line State Street. These commercial buildings dating from the late 1920s to early 1930s remain intact and are occupied by restaurants and specialty shops.

General Description: McAdoo Heights has a mix of residential, commercial and institutional properties. While the majority of the neighborhood, and all but one of the surveyed properties, is residential, the neighborhood also contains two churches, and a historic commercial corridor along State Street. These commercial buildings remain intact and are occupied by restaurants and specialty shops. The majority of new development in the area is commercial retail along Cornwallis Street at the neighborhood's northern boundary. This new development is often in the form of malls with substantial open paved parking lots and structures set back from the street.

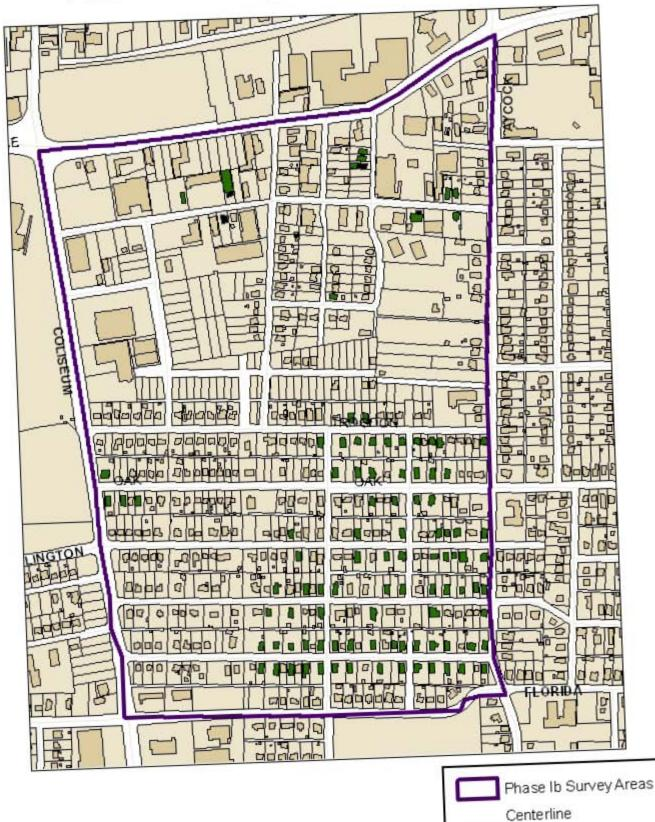
The residential portion of McAdoo Heights lies south of State Street along Palm, Bradford, Buffalo, Golden Gate, Roseland, Newlyn, Macy and Georgia streets. The houses date from the early decades of the twentieth century and are generally traditional vernacular forms with Victorian adornments, like the one-story triple-A at 1928 Golden Gate Drive, or Craftsman bungalows, like the one at 1703 Roseland Street. Houses are set close to one another on small narrow lots. There are no sidewalks, except along the commercial district on State Street, and few driveways. Common alterations include the addition of vinyl or aluminum siding or asbestos shingles, the replacement of windows and/or doors and the enclosure of porches.

Recommendations for Future Survey Work: Low priority

National Register district eligibility is unlikely in McAdoo Heights. In scale and style it is essentially a mill village but without a mill. While it retains an early-twentieth-century commercial district, the historic association of the neighborhood with nearby Revolution and White Oak mills has been severed by roadway design along North Church Street and the commercial development that followed. The majority of properties have been altered; only five of the 74 properties recorded retain a high

degree of integrity. The remainder of the McAdoo Heights neighborhood, not documented in the 1989-1990 survey or updated as part of this project, is not recommended for additional survey.

Piedmont Heights Survey Area



Phase I-b Properties DemolishedBuildings

BuildingFootprints

PIEDMONT HEIGHTS

Approximate number of properties recorded during Phase I-b: 90 (including 7 demolitions)

Location: The Piedmont Heights neighborhood is in southwest Greensboro near the University of North Carolina at Greensboro campus and just east of the Greensboro Coliseum complex. It is bounded by West Lee Street and the Southern Railway line to the north, Aycock Street to the east, Florida Street to the south and South Chapman Street to the west, encompassing twenty-nine blocks.

History: Platted in 1905 by the American Suburban Corporation, Piedmont Heights was a blue-collar suburb that experienced steady growth through the early twentieth century. Many of the residents worked at the lumber companies and other industries along the Southern Railroad and the Lee Street corridor. Electric streetcars extended from the adjacent Glenwood neighborhood into Piedmont Heights along Grove and Aycock streets.

General Description: Piedmont Heights is laid out on a grid street plan. The northern part of the neighborhood, north of Trogdon Street, is a mix of residential, commercial and industrial uses and structures. This area has seen the most alteration to structures and demolition. The southern part of the neighborhood, south of Trogdon Street, is almost exclusively residential and retains its original scale, relationship of houses to the street, and mature tree canopy. There are a few sidewalks, predominantly on the north-south boundary streets of Aycock and Chapman.

Of the roughly 97 properties recorded in 1989-1990, seven properties have been demolished—three properties on Holbrook Street, two properties on Van Wert Street, one on Grove Street, and one on Fuller Street. Two of these parcels, 1012 Fuller Street and 1709 Holbrook Street, have new modular structures on them.

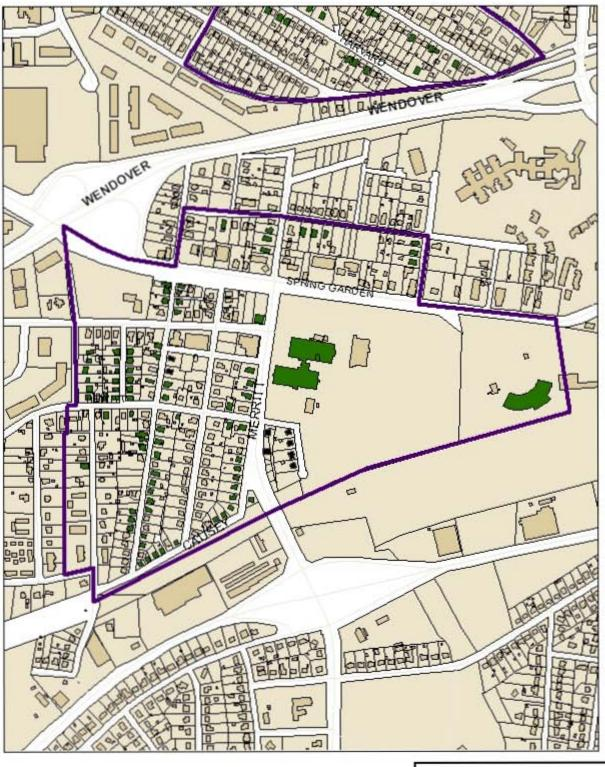
In its southern portion, Piedmont Heights retains good examples of house forms common in southwest Greensboro in the early twentieth century. Predominant among these are one-story, frame dwellings with Craftsman details, porches and, most commonly, hipped or gable roofs. Only five houses surveyed in the neighborhood are two-stories in height, all are vernacular Queen Anne dwellings, with multiple rooflines and wrap porches supported by turned posts. This influence of the late Queen Anne style was likely more prominent in the northern portion of the neighborhood, which developed first but has seen substantial demolition due to its proximity to the Lee Street boundary. Common alterations in the neighborhood include the covering of original siding with vinyl, aluminum or asbestos, and replacement windows.

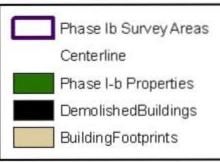
Recommendations for Future Survey Work: Medium priority

While Piedmont Heights is an extant example of an early-twentieth-century street car neighborhood in Greensboro, the integrity of its built environment is diminished

by the level of alteration. National Register district eligibility is unlikely. The remainder of the Piedmont Heights neighborhood, not documented in the 1989-1990 survey or updated as part of this project, should be studied only after further documentation of high-priority areas is undertaken.

Pomona Mill Village Survey Area





POMONA MILL

Approximate number of properties recorded during Phase I-b: 94 (including 13 demolitions)

Location: The Pomona Mill neighborhood is located approximately three miles west of downtown Greensboro. Spread over fifteen blocks, it is bounded by Wendover Avenue to the north, Holden Street to the east, the North Carolina Railroad tracks to the south and Fir Place and Rucker Street to the west.

History: Pomona, named after the Roman goddess of fruit trees, was given its name by John Van Lindley who operated his nursery on this site in the late nineteenth century. The J. Van Lindley nursery was the leading nursery in the state at the turn of the twentieth century. In 1886 Lindley, along with business partners, began the area's industrial development with the establishment of the Pomona Terra Cotta Company at the corner of Spring Garden Street and Pomona Drive. In 1897 this industrial development was expanded with the construction of the Pomona Cotton Mill at the southeast corner of Spring Garden and Merritt Drive. adjacent to the nursery. The construction of a mill village to house the workers of the industries followed west of Merritt and north and south of Spring Garden. The Pomona Mill Village, which would house close to 1,000 people by 1900, remained independent of the City of Greensboro until it was annexed in 1957. Whether the J. Van Lindley Nursery and the Pomona Terra Cotta Company went out of business or left the area, and when, is unknown; new construction on their sites dates to the 1970s and 1980s. The operations of the Pomona Cotton Mill were moved to Gulf. North Carolina in the 1970s but the headquarters remained in Greensboro until the company was liquidated in 1981.

General Description: Pomona Mill Village is laid out on an irregular street plan with streets that terminate at mill entrances and railroad tracks. The southern part of the neighborhood, south of Spring Garden, reads as more of a mill village with small, unadorned vernacular dwellings set on small lots close to the road. North of Spring Garden the neighborhood boasts more stylish houses such as Craftsman bungalows of larger size on more substantial lots and with more mature trees.

The Pomona Mill neighborhood has lost all of its industrial buildings. Structures associated with the J. Van Lindley Nursery and the Pomona Terra Cotta Company were demolished prior to the 1989-1990 survey. Since then, the Southern Railway Roundhouse has been demolished, and the Pomona Cotton Mill was in the process of being demolished when it was surveyed in the spring of 2008. The only non-residential structure that remains in the village is the commercial building on the west side of the 800 block of Merritt Drive.

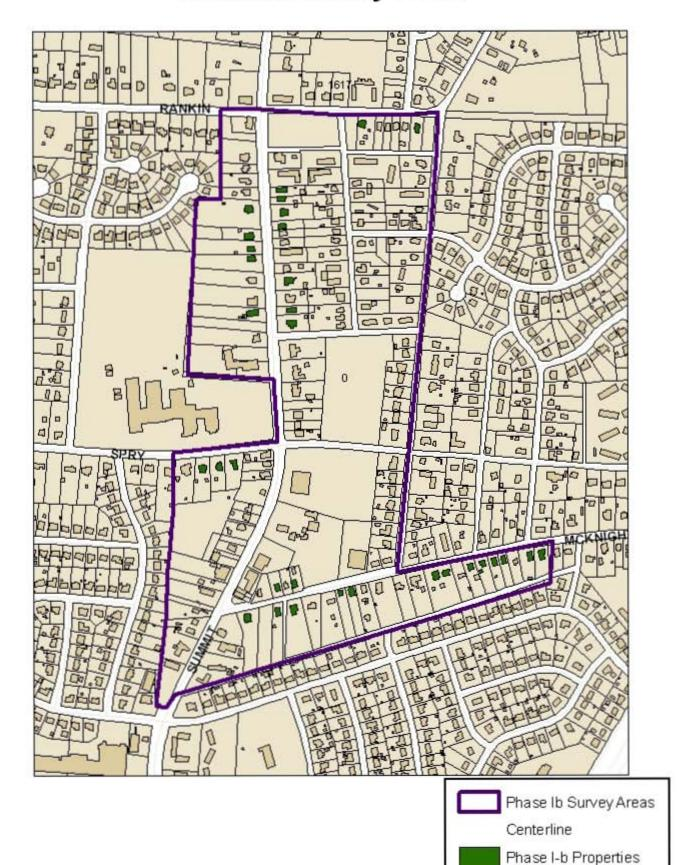
Houses in Pomona Mill Village have also seen a significant rate of demolition. A row of mill houses on Blunt Street, the only residential structures in the southeast corner of the neighborhood between the cotton mill and the railroad tracks, have

been demolished. An additional nine residential properties have also been demolished.

Recommendations for Future Survey Work: Low priority

The pivotal industrial buildings that were related to the residential Pomona Mill Village have all been lost. Only three of the 94 surveyed properties retain a high degree of integrity. The combination of these two facts makes National Register district eligibility unlikely. The remainder of the Pomona Mill neighborhood, not recorded in the 1989-1990 survey or updated as part of this project, is not recommended for additional survey.

Rankin Survey Area



DemolishedBuildings

BuildingFootprints

RANKIN

Approximate number of properties recorded during Phase I-b: 31

Location: The Rankin neighborhood is three miles northeast of downtown Greensboro and is bounded by McKnight Mill Road on the south, Oberlin Drive to the west, Rankin Road to the north and North O'Henry Boulevard to the east, covering nine blocks.

History: Rankin likely got its name from J.A. Rankin who held large amounts of land in northeast Greensboro in the early twentieth century. The land where the Rankin neighborhood now sits was subdivided in 1925 and incorporated into the city limits less than a decade later. The structures in the neighborhood indicate that the area developed in the years immediately following its subdivision. The sampling of properties surveyed indicates that Rankin has seen little change since the midtwentieth century. In the areas surveyed there were no post-1950s-style dwellings, no demolitions since the 1989-1990 survey, and no infill.

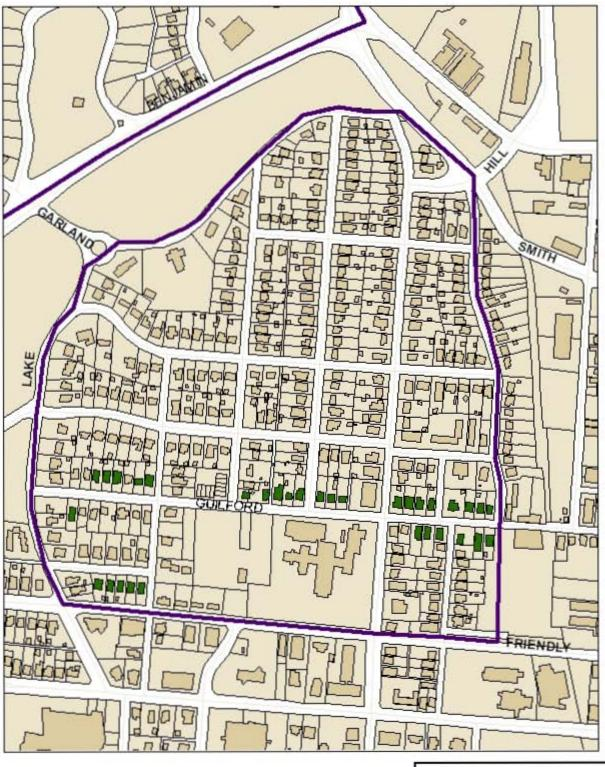
General Description: Rankin is laid out on an irregular street plan with some curvilinear streets. The residential area is compromised at its edges with modern commercial development that is seeping further into the neighborhood. This is most noticeable on the eastern boundary of the neighborhood along North O'Henry Boulevard but it is also taking place at the southern end of the neighborhood along Summit Avenue. Mature tree cover remains in most of the neighborhood with the exception of McKnight Mill Road which, particularly on the south side, is void of large trees and established plantings.

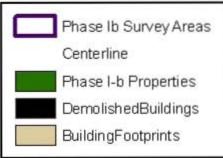
The houses in Rankin are predominantly bungalows, including both elaborate side gable forms with façade dormers and more simplified front gable dwellings with Craftsman details. A sampling of earlier, one-story triple-A dwellings as well as later Colonial Revival and Period Cottage structures is also found in the district. Only six of the surveyed structures maintain their original exterior wall sheathing. Common replacement materials are vinyl or aluminum siding and asbestos shingles. Other common alterations are replacement windows and doors and alterations to porch posts.

Recommendations for Future Survey Work: Low Priority.

The Rankin neighborhood has a nice collection of 1920s-era structures, many of which have seen some alteration. There are numerous examples of this throughout Greensboro and there is nothing unique or of exceptional historical significance about the structures in Rankin that set them above the general housing stock of the period. The remainder of the Rankin neighborhood, not surveyed in the 1989-1990 survey or updated as part of this project, is not recommended for additional survey.

Westerwood Survey Area





WESTERWOOD

Approximate number of properties recorded during Phase I-b: 34 (including 1 demolition)

Location: The Westerwood neighborhood is located one-mile west of downtown Greensboro. Encompassing twenty-five blocks, it is bounded by East Lake Drive and Battleground Avenue to the north, West Friendly Street to the south, Hillside Drive to the east, and East Lake Drive to the west.

History: The 1920s and 1930s were the boom decades for Westerwood. Their proximity to downtown made the location desirable for middle-class housing. The development of these neighborhoods is credited to local developer Arthur K. Moore, who platted Westerwood in 1919. Construction followed immediately thereafter. City Directories for the period list a variety of middle-class occupants such as salesmen, stenographers, clerks and small business owners.

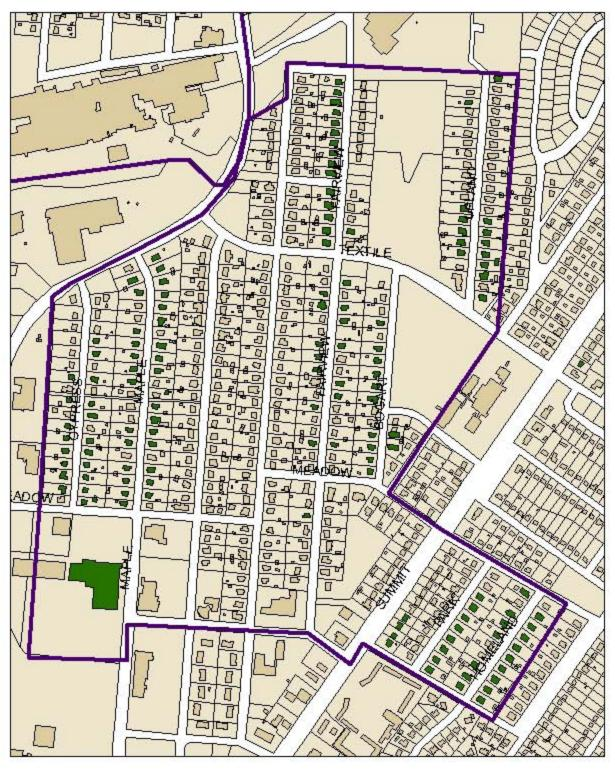
General Description: The Westerwood neighborhood is typical of a middle class residential neighborhood developed in the 1920s and 1930s. The streets are laid out in a combination of grid and curvilinear streets. Visual patterns are created by the uniform lot sizes and building setbacks. Sidewalks are separated from the street by planting strips and granite curbs. Mature trees are found throughout the neighborhood.

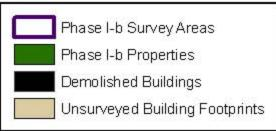
The eastern portion of the survey area has the earliest structures, predominantly Craftsman bungalows with a few Colonial Revival and late-Victorian dwellings. Craftsman bungalows are also present at the western end of the survey area but the slightly later era of construction is visible in the presence of Cape Cod and Period Cottage dwellings. One teardown of a previously surveyed building was noted during Phase I-b located at 907 Guilford Avenue.

Recommendations for Future Survey Work: High priority

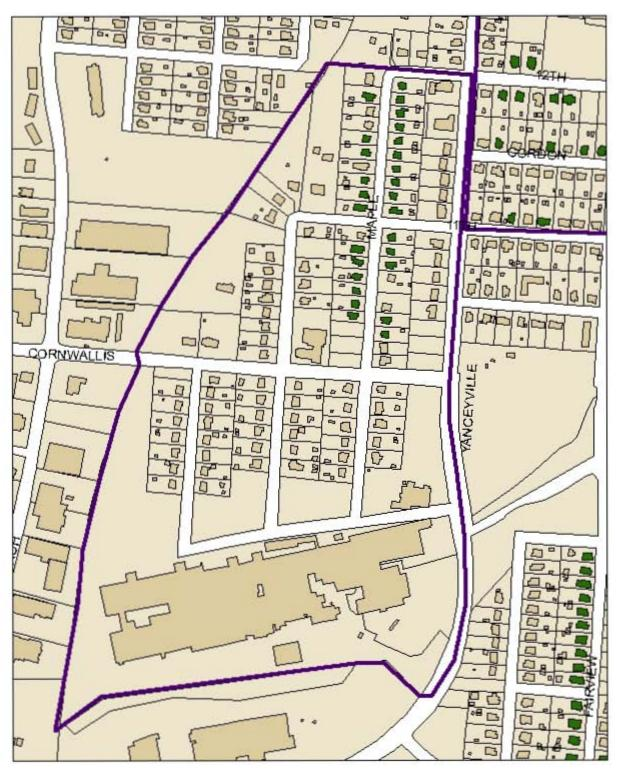
The quality and integrity of the building stock in Westerwood merits more thorough documentation than was completed during Phase I-a and Phase I-b. This neighborhood has been on the Study List since 1990 and still appears to be eligible for National Register listing. An attempt to designate the area as a local historic district in 199X failed due to owner objections. Re-evaluating the area for National Register or local designation should consider a larger district incorporating the Lake Daniel neighborhood to the north and Latham Park to the northeast.

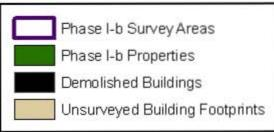
Proximity Survey Area



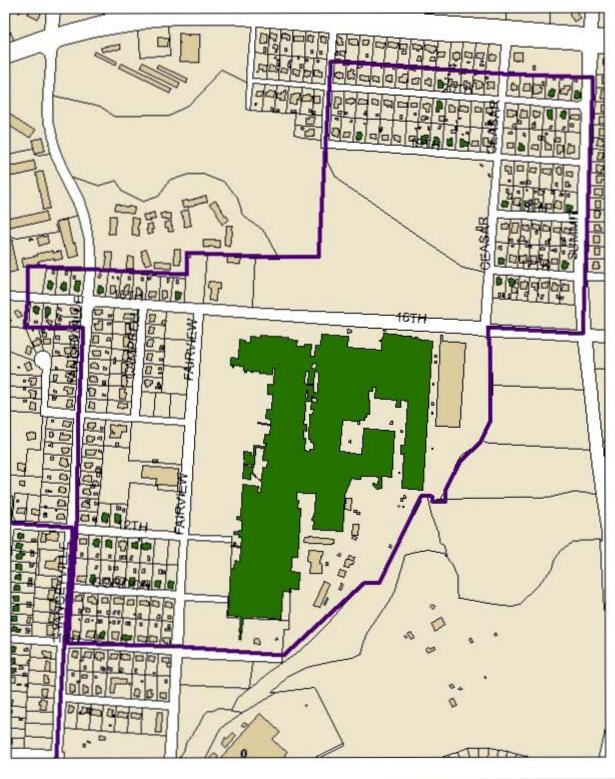


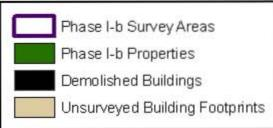
Revolution Survey Area





White Oak Survey Area





WHITE OAK /PROXIMITY/REVOLUTION

Approximate number of properties recorded during Phase I-b: 198 (including 2 demolitions)

Location: The Northeast Greensboro mill villages associated with the White Oak, Proximity and Revolution mills are spread out over forty-one blocks roughly bounded by East Cone Boulevard to the north, North O'Henry Road to the east, East Wendover Avenue to the south and North Church Street to the west.

History: In 1895 brothers Moses and Caesar Cone purchased approximately 2,000 acres in northeast Greensboro from the North Carolina Iron and Steel Company. Over the next half-century the Cone brothers would build a textile empire on the site. The Proximity and Revolution Cotton Mills were constructed and in operation before the turn of the twentieth century. White Oak Cotton Mills was completed in 1905 and Proximity Print Works in 1912.

Adjacent to these mills the Cones' Proximity Manufacturing Company built mill villages to provide rentable housing for their workers. Located outside the city limits, these villages were completely self-sufficient. In addition to housing, they included churches, stores, YMCAs and schools, all constructed and supported by the mills. There were also company farms that produced dairy products, beef, pork and flour that was sold in company stores in the villages.

The mills continued to build new houses, and maintained existing ones, into the 1940s. In the late 1940s and 1950s the Cone Mills Corporation, Proximity Manufacturing Company's successor, sold the villages. Following the sale of the villages, the mills, with the exception of White Oak which remains in operation today, were closed. The original Proximity Cotton Mill has been demolished. Revolution Cotton Mill, closed in 1982, has been converted into a business incubator. A portion of Proximity Print Works still stands at the north end of Upland Drive just south of White Oak Mill across the railroad tracks.

General Description: Within the large area that encompasses the northeast Greensboro mill villages there are five distinct villages: White Oak, Revolution, Proximity, Proximity New Town, and Proximity Print Works. The White Oak mill village wraps around the White Oak Plant to the west and north on 11th to 20th streets from Yanceyville Street to Summitt Avenue. The Revolution mill village stretches north from the mill on Maple and Cypress Streets. Proximity mill village extends south from Revolution Mills to East Wendover Avenue and from Church Street to N. O'Henry. Within the Proximity mill village are the villages of Proximity New Town on Homeland and Park, and Proximity Print Works on Upland.

All of the northeast Greensboro mill villages are set on grid street plans and centered on the mills. Houses are generally small and set on small lots in close proximity to one another. There are no sidewalks. Mature trees in the villages are almost exclusively in rear yards, providing no canopy over the streets. In each

village there are a rear alleys bisecting the blocks and providing access to the onestory, frame front gable garages constructed by the mills. These garages still stand in large numbers in each of the villages.

The early villages of White Oak, Revolution and Proximity contain plainly finished frame, side- and front-gable dwellings. These houses are predominantly one-story, single-pile dwellings with a center chimney and a shed roof front porch. Two-story variations were constructed but in significantly fewer numbers. The later villages of Proximity New Town and Proximity Print Works are similar to the earlier villages in landscape and scale but contain Craftsman bungalows. These bungalows are one-story, most commonly front gable, and finished in brick with front gable porches. Prior to the villages being sold in the late 1940s and 1950s the mills clad most of the frame buildings in aluminum or asphalt siding. This did not occur in the later villages because of their brick exteriors, resulting in less alteration.

Recommendations for Future Survey Work: High priority

The mill villages associated with the Proximity, Revolution and White Oak mills are the most intact examples of mill housing in Greensboro. The villages contain sizeable concentrations of intact mill housing and retain the industrial structures of Revolution and White Oak Mills. National Register eligibility for some portion of this area is likely, but the appropriate boundary can not be determined from the work completed in Phase I-b since the survey was not comprehensive. The remainder of properties in these villages, not surveyed in the 1989-1990 survey or updated as part of this project, are recommended for additional survey at this time.

Appendix A List of Greensboro's National Register Properties

Site #	FullName	Town	NRCODE	NRLISTDT	SLDATE	Location
	Agricultural & Technical College of North					E. side Dudley St. between Bluford St. and Headen
GF 198	Carolina Historic District	Greensboro	1377	20-Oct-88	31-Jan-85	•
GF1131	Bennett College Historic District	Greensboro	1671	03-Apr-92	21-Jul-88	
GF 1	Blandwood	Greensboro	26	17-Apr-70	19-Sep-69	447 East Washington Street
GF3118	Buffalo Presbyterian Church and Cemetery	Greensboro	2208	16-Sep-02	08-Jun-00	806 16th Street
GF 2	Bumpass-Troy House	Greensboro	498	06-Dec-77	17-Mar-76	114 S. Mendenhall Street
	David Caldwell Log College Site (Archaeology)	Greensboro	757	13-Jan-82	16-Apr-71	Between Cornwallis Dr., Hobbs Rd., and Holden Rd.
GF 20	Central Fire Station (OVERBUILT?)	Greensboro	669	25-Apr-80		318 N. Greene Street
GF1248	College Hill Historic District	Greensboro	1722	04-Nov-93	11-Apr-85	W. Friendly, S. Spring, Fremman Mill Rd, W. Lee, Tate
GF 38	Dixon-Leftwich-Murphy House	Greensboro	836	23-Sep-82		507 Church St.
GF3262	Downtown Greensboro Historic District	Greensboro	792	17-Jun-82	16-Apr-81	along Elm Street
GF3262	Downtown Greensboro Historic District Additional Documentation	Greensboro	2304	02-Jul-04		along Elm Street
GF1398	James B. Dudley High School and Gymnasium	Greensboro	2237	11-Apr-03	11-Oct-90	1200 Lincoln Street (E side @ S end)
GF1132	(former) East White Oak School	Greensboro	1672	21-Apr-92	11-Oct-90	1801 Tenth Street
GF 174	William Fields House	Greensboro	1124	05-Dec-85	17-Mar-76	447 Arlington St.
GF 178	First Presbyterian Church	Greensboro	1024	25-Apr-85		220 Church Street
GF1130	Fisher Park Historic District	Greensboro	1651	22-Jan-92	12-Apr-90	Bessemer & Fisher Ave, Wharton & Church Sts
GF3251	Fisher Park Historic District Boundary Expansion	Greensboro	1851	12-Sep-96		507 N. Church Street
GF1133	Edward J. Forney House	Greensboro	1673	21-Apr-92	13-Oct-88	1402 Spring Garden Street
GF 3	Founders Hall, Guilford College REMOVED?	Greensboro	244	14-Mar-73	25-Apr-72	· ·
GF 24	Julius I. Foust Building	Greensboro	692	11-Sep-80	17-Mar-76	1000 W. Spring Garden St. at Campus Drive
GF 171	John Marion Galloway House	Greensboro	894	21-Jul-83	14-Oct-82	1007 N. Elm St.
GF 7	Stephen Gardner House	Greensboro	342	15-Oct-74	17-Oct-73	5003 Wiley Davis Road (SR1383)

Site #	FullName	Town	NRCODE	NRLISTDT	SLDATE	Location
GF 4	Green Hill Cemetery Gatekeeper's House	Greensboro	612	29-May-79		700 Battleground Ave.
GI 4	Greensboro Historical Museum (First	Greensboro	012	29-111ay-79		700 Battieground Ave.
GF 178	Presbyterian Church)	Greensboro	1024	25-Apr-85	21-Jul-78	130 Summit Ave.
	·			·		801 Westover Terrace (W side b/t Parkway &
GF 610	Greensboro Senior High School	Greensboro	2389	07-Sep-05	11-Oct-90	Campus)
GF1149	Guilford College Historic District-bou. redu.	Greensboro	2123	27-Jun-01		5800 West Friendly Avenue
	Guilford College Historic District	Greensboro	1552	21-Jun-90	13-Apr-89	5800 W. Friendly Avenue
GF 5	(former) Guilford County Courthouse	Greensboro	1448	10-May-79	23-May-77	258 N. Main St.
GF 19	Hillside (Julian Price House)	Greensboro	657	01-Feb-80	25-Jul-79	301 Fisher Park Circle
GF1252	Hoskins House Historic District	Greensboro	1319	15-Mar-88	16-Nov-83	SE. corner New Garden Rd. and US 220
GF 9	Charles H. Ireland House	Greensboro	613	29-May-79	17-Mar-76	602 West Friendly Ave.
				·		Bnd by Country Club Dr., Woodland Dr., and N. Elm
GF 204	Irving Park Historic District	Greensboro	1771	21-Feb-95	14-Jan-94	
GF 11	Jefferson Standard Building	Greensboro	439	28-May-75		NW. corner Elm and Market St.
	Kimrey-Haworth House	Greensboro	1612	14-Mar-91	13-Apr-89	5307 W. Friendly Ave.
GF 40	Latham-Baker House	Greensboro	850	11-Dec-82	16-Apr-82	412 Fisher Park Circle
GF1134	Lyndon Street Townhouses	Greensboro	1669	03-Apr-92	17-Mar-76	195-201 Lyndon Street
GF 175	Hardin Thomas Martin House	Greensboro	1132	19-Dec-85		204 N. Mendenhall Street
GF1135	(former) Charles D. McIver School	Greensboro	1668	03-Apr-92	12-Apr-90	617 W. Lee Street
GF1136	(former) Pomona High School	Greensboro	1666	25-Jan-95	12-Apr-90	2201 Spring Garden Street
	Revolution Cotton Mills	Greensboro	934	01-Mar-84	25-Jul-83	Bounded roughly by Ynyvle St, 9th St, S. RR, & N Buff. Ck
GF1137	(former) L. Richardson Memorial Hospital	Greensboro	1667	03-Apr-92		603 S. Benbow Street
GF 16	Michael Sherwood House	Greensboro	522	31-Jan-78	17-Mar-76	426 W. Friendly Ave.
	South Greensboro Historic District	Greensboro	1650	20-Dec-91	11-Oct-90	
GF 366	Sigmund Sternberger House	Greensboro	1694	16-Apr-93	10-Jan-92	712 Summit Avenue
GF1267	Summit Avenue Historic District	Greensboro	1712	05-Aug-93	12-Apr-90	CHestnut, E Bessemer, Dewey & Park Sts
GF1249	Union Cemetery	Greensboro	1724	21-Oct-93	08-Jul-92	S. Elm, E. Whittington, & Arlington Streets
GF 18	Wafco Mills	Greensboro	614	30-May-79	17-Mar-76	801 McGee Street

Site #	FullName	Town	NRCODE	NRLISTDT	SLDATE	Location
GF 165	Dr. David P. Weir House (Greensboro Women's Club Clubhouse)	Greensboro	962	12-Jul-84	08-Jan-81	223 N. Edgeworth St.
GF 86	West Market Street Methodist Church	Greensboro	1130	19-Dec-85	17-Mar-76	302 W. Market St.
GF1138	White Oak New Town Historic District	Greensboro	1670	03-Apr-92	11-Oct-90	
GF 375	World War Memorial Stadium	Greensboro	2100	12-Apr-01	09-Jul-98	510 Yanceyville St.

Appendix B List of Survey Site Numbers Assigned During Phase I-b

Complete Survey List by Survey Site Number

Guilford County

SSN	Property Name and Location	Town/vicinity
add7	House 809 Pearson Street Asheboro Street	Greensboro
GF0262	House 212 Martin Luther King Jr Drive Asheboro Street	Greensboro
GF0282	House 1409 Randolph Avenue Asheboro Street	Greensboro
GF0284	House 1601 Randolph Avenue Asheboro Street	Greensboro
GF0316	House 2823 E. Bessemer Avenue Bessemer	Greensboro
GF0330	House 3610 Greensboro Street Bessemer	Greensboro
GF0331	House 3612 Greensboro Street Bessemer	Greensboro
GF0342	House 617-A Joseph Terrace Bessemer	Greensboro
GF0351	House 207 Penn Place Bessemer	Greensboro
GF0354	House 512 Pine Street Bessemer	Greensboro
GF0358	House 3501 Sunnycrest Avenue Bessemer	Greensboro
GF0365	House 3006 E. Bessemer Avenue Bessemer	Greensboro
GF0521	School 1632 Ball Street Edgeville	Greensboro
GF0522	House 1700 Ball Street Edgeville	Greensboro
GF0529	House 1514 Ridgewood Avenue Edgeville	Greensboro
GF0530	House 1525 Ridgewood Avenue Edgeville	Greensboro
GF0673	House 505 Muirs Chapel Road Guilford College	Greensboro
GF0685	House 301 Huffman Street Edgeville	Greensboro

Friday, August 29, 2008 Page 1 of 67

GF0686	House 2002 Stamey Street Jonesboro	Greensboro
GF0720	House 1109 Briarcliff Road Latham Park	Greensboro
GF0721	House 1221 Briarcliff Road Latham Park	Greensboro
GF0722	House 1200 W. Northwood Street Latham Park	Greensboro
GF0733	House 4317 Harvard Avenue Highland Park West	Greensboro
GF0734	House 204 Lehigh Street Highland Park West	Greensboro
GF0748	House 1403 Garland Drive Lake Daniel	Greensboro
GF0749	House 1360 Seminole Drive Lake Daniel	Greensboro
GF0750	House 1362 Seminole Drive Lake Daniel	Greensboro
GF0751	House 705 Twyckenham Drive Lake Daniel	Greensboro
GF0752	House 808 Twyckenham Drive Lake Daniel	Greensboro
GF0760	House 519 Guilford Avenue Westerwood	Greensboro
GF0761	House 520 Guilford Avenue Westerwood	Greensboro
GF0762	House 605 Guilford Avenue Westerwood	Greensboro
GF0768	House 1607 Elwood Avenue Piedmont Heights	Greensboro
GF0866	House 2007 Hassall Street Jonesboro	Greensboro
GF0868	House 203 Hassall Street Jonesboro	Greensboro
GF0997	House 600 Lowdermilk Street Bessemer	Greensboro
GF1150	Dealus Ballinger Fam House 5908 Ballinger Road Guilford College	Greensboro
GF1151	Jonathan Ballinger Farm House 5926 Ballinger Road Guilford College	Greensboro

Friday, August 29, 2008 Page 2 of 67

GF1152	House 711 FrancisKing Street Guilford College	Greensboro
GF1159	Coble farm House 6010 W. Friendly Avenue Guilford College	Greensboro
GF1162	House NW Friendly and Muir's Chapel Guilford College	Greensboro
GF1172	House 1409 New Garden Road Guilford College	Greensboro
GF1173	House Fleming Road Guilford College	Greensboro
GF1199	House 6105 W. Friendly Road Guilford College	Greensboro
GF1205	House 301 College Road Guilford College	Greensboro
GF1212	House 703 Francis King Street Guilford College	Greensboro
GF1213	House 1101 New Garden Road Guilford College	Greensboro
GF1215	House 5889 Old Oakge Road Guilford College	Greensboro
GF1218	House 613 DolleyMadison Road Guilford College	Greensboro
GF1219	House 523 College Road Guilford College	Greensboro
GF1219a	House 523 College Road Guilford College	Greensboro
GF1231	House 2870 Horsepen Creek Road Guilford College	Greensboro
GF1245	House SW New Garden and Horsepen Creek Guilford College	Greensboro
GF1258	House 6215 Ballinger Road Guilford College	Greensboro
GF1407	House 3004 N. Church Street Jasons Ham Town	Greensboro
GF1408	House 217 Fields Street Jasons Ham Town	Greensboro
GF1454	site/marker 5910-5924 W. Friendly Avenue Guilford College	Greensboro
GF1519	House 1815 Golden Gate Drive McAdoo Heights	Greensboro

Friday, August 29, 2008 Page 3 of 67

GF1524	House 1703 Roseland Street McAdoo Heights	Greensboro
GF1526	House 406 Shelton Street McAdoo Heights	Greensboro
GF1528	House 412 State Street McAdoo Heights	Greensboro
GF1616	House 707 Cranbrook Drive Pomona Mill	Greensboro
GF1617	House 804 Cranbrook Drive Pomona Mill	Greensboro
GF1623	Pomona Cotton Mill House 801 Merritt Drive Pomona Mill	Greensboro
GF1625	Pomona Mill Commercial Block Commercial Building 3702 Clifton Road Pomona Mill	Greensboro
GF1637	House 1305 Bogart Street Proximity	Greensboro
GF1638	House 1415 Bogart Street Proximity	Greensboro
GF1642	House 1304 Maple Street Proximity	Greensboro
GF1643	House 1506 Maple Street Proximity	Greensboro
GF1649	House 1208 Homeland Avenue Proximity	Greensboro
GF1651	proximity mill House 1203 Maple Street Proximity	Greensboro
GF2025	House 3301 Spring Garden Street Guilford College	Greensboro
GF2089	House 3008 Kentwood Street Bessemer	Greensboro
GF2144	House 2420 Fairview Street White Oak	Greensboro
GF4967	House 1506 Garland Drive Lake Daniel	Greensboro
GF4968	House 803 Twyckenham Drive Lake Daniel	Greensboro
GF4969	House 804 Twyckenham Drive Lake Daniel	Greensboro
GF4970	House 1400 Seminole Drive Lake Daniel	Greensboro

Friday, August 29, 2008 Page 4 of 67

GF4971	House 1402 Seminole Drive Lake Daniel	Greensboro
GF4972	House 1113 Briarcliff Road Latham Park	Greensboro
GF4973	House 1115 Briarcliff Road Latham Park	Greensboro
GF4974	House 1116 Briarcliff Road Latham Park	Greensboro
GF4975	House 1209 Briarcliff Road Latham Park	Greensboro
GF4976	House 1211 Briarcliff Road Latham Park	Greensboro
GF4977	House 1213 Briarcliff Road Latham Park	Greensboro
GF4978	House 1215 Briarcliff Road Latham Park	Greensboro
GF4979	House 1109 Hill Street Latham Park	Greensboro
GF4980	House 1110 Hill Street Latham Park	Greensboro
GF4981	House 1111 Hill Street Latham Park	Greensboro
GF4981 GF4982		Greensboro Greensboro
	1111 Hill Street Latham Park House	
GF4982	1111 Hill Street Latham Park House 1112 Hill Street Latham Park House	Greensboro
GF4982 GF4983	1111 Hill Street Latham Park House 1112 Hill Street Latham Park House 1115 Hill Street Latham Park House	Greensboro Greensboro
GF4982 GF4983 GF4984	1111 Hill Street Latham Park House 1112 Hill Street Latham Park House 1115 Hill Street Latham Park House 1116 Hill Street Latham Park House	Greensboro Greensboro
GF4982 GF4983 GF4984 GF4985	1111 Hill Street Latham Park House 1112 Hill Street Latham Park House 1115 Hill Street Latham Park House 1116 Hill Street Latham Park House 1117 Hill Street Latham Park House	Greensboro Greensboro Greensboro
GF4982 GF4983 GF4984 GF4985 GF4986	1111 Hill Street Latham Park House 1112 Hill Street Latham Park House 1115 Hill Street Latham Park House 1116 Hill Street Latham Park House 1117 Hill Street Latham Park House 1118 Hill Street Latham Park House 1118 Hill Street Latham Park House	Greensboro Greensboro Greensboro Greensboro
GF4982 GF4983 GF4984 GF4985 GF4986 GF4987	1111 Hill Street Latham Park House 1112 Hill Street Latham Park House 1115 Hill Street Latham Park House 1116 Hill Street Latham Park House 1117 Hill Street Latham Park House 1118 Hill Street Latham Park House 1119 Hill Street Latham Park House 1119 Hill Street Latham Park House	Greensboro Greensboro Greensboro Greensboro Greensboro

Friday, August 29, 2008 Page 5 of 67

GF4991	House 1204 Hill Street Latham Park	Greensboro
GF4992	House 1215 Hill Street Latham Park	Greensboro
GF4993	House 1214 Hill Street Latham Park	Greensboro
GF4994	House 1216 Hill Street Latham Park	Greensboro
GF4995	House 1218 Hill Street Latham Park	Greensboro
GF4996	House 1212 Grayland Street Latham Park	Greensboro
GF4997	House 1114 Grayland Street Latham Park	Greensboro
GF4998	House 1109 Grayland Street Latham Park	Greensboro
GF4999	House 1107 Grayland Street Latham Park	Greensboro
GF5000	House 1105 Grayland Street Latham Park	Greensboro
GF5001	House 1124 Parish Street Latham Park	Greensboro
GF5002	House 1127 Parish Street Latham Park	Greensboro
GF5003	House 1132 Parish Street Latham Park	Greensboro
GF5004	House 1133 Parish Street Latham Park	Greensboro
GF5005	House 1135 Parish Street Latham Park	Greensboro
GF5006	House 2000 Stamey Street Jonesboro	Greensboro
GF5007	House 2001 Stamey Street Jonesboro	Greensboro
GF5008	House 2005 Stamey Street Jonesboro	Greensboro
GF5009	House 1712 Ryan Street Edgeville	Greensboro
GF5010	House 1501 Elwood Avenue Piedmont Heights	Greensboro

Friday, August 29, 2008 Page 6 of 67

GF5011	House 1504 Elwood Avenue Piedmont Heights	Greensboro
GF5012	House 1507 Elwood Avenue Piedmont Heights	Greensboro
GF5013	House 1510 Elwood Avenue Piedmont Heights	Greensboro
GF5014	House 1511-B Elwood Avenue Piedmont Heights	Greensboro
GF5015	House 1514 Elwood Avenue Piedmont Heights	Greensboro
GF5016	House 1515 Elwood Avenue Piedmont Heights	Greensboro
GF5017	House 1518 Elwood Avenue Piedmont Heights	Greensboro
GF5018	House 1519 Elwood Avenue Piedmont Heights	Greensboro
GF5019	House 1600 Elwood Avenue Piedmont Heights	Greensboro
GF5020	House 1601 Elwood Avenue Piedmont Heights	Greensboro
GF5021	House 1602 Elwood Avenue Piedmont Heights	Greensboro
GF5022	House 1010 Fuller Street Piedmont Heights	Greensboro
GF5023	House 1608 Elwood Avenue Piedmont Heights	Greensboro
GF5024	House 1614 Elwood Avenue Piedmont Heights	Greensboro
GF5025	House 1615 Elwood Avenue Piedmont Heights	Greensboro
GF5026	House 1618 Elwood Avenue Piedmont Heights	Greensboro
GF5027	House 1619 Elwood Avenue Piedmont Heights	Greensboro
GF5028	House 1700 Elwood Avenue Piedmont Heights	Greensboro
GF5029	House 1701 Elwood Avenue Piedmont Heights	Greensboro
GF5030	House 1704 Elwood Avenue Piedmont Heights	Greensboro

Friday, August 29, 2008 Page 7 of 67

GF5031	House 1705 Elwood Avenue Piedmont Heights	Greensboro
GF5032	House 1708 Elwood Avenue Piedmont Heights	Greensboro
GF5033	House 1709 Elwood Avenue Piedmont Heights	Greensboro
GF5034	House 1712 Elwood Avenue Piedmont Heights	Greensboro
GF5035	House 1713 Elwood Avenue Piedmont Heights	Greensboro
GF5036	House 1716 Elwood Avenue Piedmont Heights	Greensboro
GF5037	House 1717 Elwood Avenue Piedmont Heights	Greensboro
GF5038	House 1012 Fuller Street Piedmont Heights	Greensboro
GF5039	House 1501 Grove Street Piedmont Heights	Greensboro
GF5040	House 1502 Grove Street Piedmont Heights	Greensboro
GF5041	House 1506 Grove Street Piedmont Heights	Greensboro
GF5042	House 1510 Grove Street Piedmont Heights	Greensboro
GF5043	House 1514 Grove Street Piedmont Heights	Greensboro
GF5044	House 1515 Grove Street Piedmont Heights	Greensboro
GF5045	House 1600 Grove Street Piedmont Heights	Greensboro
GF5046	House 1604 Grove Street Piedmont Heights	Greensboro
GF5047	House 1609 Grove Street Piedmont Heights	Greensboro
GF5048	House 1618 Grove Street Piedmont Heights	Greensboro
GF5049	House 1700 Grove Street Piedmont Heights	Greensboro
GF5050	House 1701 Grove Street Piedmont Heights	Greensboro

Friday, August 29, 2008 Page 8 of 67

GF5051	House 1704 Grove Street Piedmont Heights	Greensboro
GF5052	House 1709 Grove Street Piedmont Heights	Greensboro
GF5053	House 1714 Grove Street Piedmont Heights	Greensboro
GF5054	House 1715 Grove Street Piedmont Heights	Greensboro
GF5055	House 1507 Holbrook Street Piedmont Heights	Greensboro
GF5056	House 1508 Holbrook Street Piedmont Heights	Greensboro
GF5057	House 1515 Holbrook Street Piedmont Heights	Greensboro
GF5058	House 1706 Holbrook Street Piedmont Heights	Greensboro
GF5059	House 1709 Holbrook Street Piedmont Heights	Greensboro
GF5060	House 1716 Holbrook Street Piedmont Heights	Greensboro
GF5061	House 1501 Marion Street Piedmont Heights	Greensboro
GF5062	House 1507 Marion Street Piedmont Heights	Greensboro
GF5063	House 1509 Marion Street Piedmont Heights	Greensboro
GF5064	House 1511 Marion Street Piedmont Heights	Greensboro
GF5065	House 1514 Marion Street Piedmont Heights	Greensboro
GF5066	House 1600 Marion Street Piedmont Heights	Greensboro
GF5067	House 1601 Marion Street Piedmont Heights	Greensboro
GF5068	House 1605 Marion Street Piedmont Heights	Greensboro
GF5069	House 1612 Marion Street Piedmont Heights	Greensboro
GF5070	House 1613 Marion Street Piedmont Heights	Greensboro

Friday, August 29, 2008 Page 9 of 67

GF5071	House 1707 Marion Street Piedmont Heights	Greensboro
GF5072	House 1708 Marion Street Piedmont Heights	Greensboro
GF5073	House 1511 Oak Street Piedmont Heights	Greensboro
GF5074	House 1514 Oak Street Piedmont Heights	Greensboro
GF5075	House 1515 Oak Street Piedmont Heights	Greensboro
GF5076	House 1516 Oak Street Piedmont Heights	Greensboro
GF5077	House 1600 Oak Street Piedmont Heights	Greensboro
GF5078	House 1603 Oak Street Piedmont Heights	Greensboro
GF5079	House 1608 Oak Street Piedmont Heights	Greensboro
GF5080	House 1609 Oak Street Piedmont Heights	Greensboro
GF5081	House 1618 Oak Street Piedmont Heights	Greensboro
GF5082	House 1907 Oak Street Piedmont Heights	Greensboro
GF5083	House 1911 Oak Street Piedmont Heights	Greensboro
GF5084	House 1915 Oak Street Piedmont Heights	Greensboro
GF5085	House 1916 Oak Street Piedmont Heights	Greensboro
GF5086	House 1200 Van Wert Street Piedmont Heights	Greensboro
GF5087	House 4211 Harvard Avenue Highland Park West	Greensboro
GF5088	House 4215 Harvard Avenue Highland Park West	Greensboro
GF5089	House 4217 Harvard Avenue Highland Park West	Greensboro
GF5090	House 4302 Harvard Avenue Highland Park West	Greensboro

Friday, August 29, 2008 Page 10 of 67

GF5091	House 4306 Harvard Avenue Highland Park West	Greensboro
GF5092	House 4315 Harvard Avenue Highland Park West	Greensboro
GF5093	House 4321 Harvard Avenue Highland Park West	Greensboro
GF5094	House 4327 Harvard Avenue Highland Park West	Greensboro
GF5095	House 4329 Harvard Avenue Highland Park West	Greensboro
GF5096	House 200 Lehigh Street Highland Park West	Greensboro
GF5097	House 202 Lehigh Street Highland Park West	Greensboro
GF5098	House 4215 Princeton Avenue Highland Park West	Greensboro
GF5099	House 4217 Princeton Avenue Highland Park West	Greensboro
GF5100	House 4223 Princeton Avenue Highland Park West	Greensboro
GF5101	House 4232 Princeton Avenue Highland Park West	Greensboro
GF5102	House 4234 Princeton Avenue Highland Park West	Greensboro
GF5103	House 4235 Princeton Avenue Highland Park West	Greensboro
GF5104	House 4236 Princeton Avenue Highland Park West	Greensboro
GF5105	House 4237 Princeton Avenue Highland Park West	Greensboro
GF5106	House 4244 Princeton Avenue Highland Park West	Greensboro
GF5107	House	Greensboro
GF5108	4246 Princeton Avenue Highland Park West House	Greensboro
GF5109	4248 Princeton Avenue Highland Park West House	Greensboro
GF5110	4303 Princeton Avenue Highland Park West House 4306 Princeton Avenue Highland Park West	Greensboro

Friday, August 29, 2008 Page 11 of 67

GF5111	House 4310 Princeton Avenue Highland Park West	Greensboro
GF5112	House 4314 Princeton Avenue Highland Park West	Greensboro
GF5113	House 4316 Princeton Avenue Highland Park West	Greensboro
GF5114	House 205 Gant Street Jonesboro	Greensboro
GF5115	House 208 Gant Street Jonesboro	Greensboro
GF5116	House 211 Gant Street Jonesboro	Greensboro
GF5117	House 2008-2010 Hassell Street Jonesboro	Greensboro
GF5118	House 2009 Hassell Street Jonesboro	Greensboro
GF5119	House 2012 Hassell Street Jonesboro	Greensboro
GF5120	House 1712 Spencer Street Jonesboro	Greensboro
GF5121	House 1508 Ball Street Edgeville	Greensboro
GF5122	House 1512 Ball Street Edgeville	Greensboro
GF5123	House 1605 Ball Street Edgeville	Greensboro
GF5124	House 1613 Ball Street Edgeville	Greensboro
GF5125	House 1615 Ball Street Edgeville	Greensboro
GF5126	House 1701 Ball Street Edgeville	Greensboro
GF5127	House 1703 Ball Street Edgeville	Greensboro
GF5128	House 1706 Ball Street Edgeville	Greensboro
GF5129	House 1510 Boone Street Edgeville	Greensboro
GF5130	House 1511 Boone Street Edgeville	Greensboro

Friday, August 29, 2008 Page 12 of 67

GF5131	House 1303 Elmer Street Edgeville	Greensboro
GF5132	House 1308 Elmer Street Edgeville	Greensboro
GF5133	House 1314 Elmer Street Edgeville	Greensboro
GF5134	House 1406 Elmer Street Edgeville	Greensboro
GF5135	House 1410 Elmer Street Edgeville	Greensboro
GF5136	House 1306 N. English Street Edgeville	Greensboro
GF5137	House 1110 N. English Street Edgeville	Greensboro
GF5138	House 1600 N. O Henry Blvd. Edgeville	Greensboro
GF5139	House 1606 N. O Henry Blvd. Edgeville	Greensboro
GF5140	House 1608 N. O Henry Blvd. Edgeville	Greensboro
GF5141	House 1612 N. O Henry Blvd. Edgeville	Greensboro
GF5142	House 1708 Phillips Avenue Edgeville	Greensboro
GF5143	House 1712 Phillips Avenue Edgeville	Greensboro
GF5144	House 1716 Phillips Avenue Edgeville	Greensboro
GF5145	House 1720 Phillips Avenue Edgeville	Greensboro
GF5146	House 1734 Phillips Avenue Edgeville	Greensboro
GF5147	House 1512 Ridgewood Avenue Edgeville	Greensboro
GF5148	House 1530 Ridgewood Avenue Edgeville	Greensboro
GF5149	House 1602 Ridgewood Avenue Edgeville	Greensboro
GF5150	House 1609 Ridgewood Avenue Edgeville	Greensboro

Friday, August 29, 2008 Page 13 of 67

GF5151	House 1701 Textile Drive Edgeville	Greensboro
GF5152	House 2004 Textile Drive Edgeville	Greensboro
GF5153	House 2005 Textile Drive Edgeville	Greensboro
GF5154	House 2010 Textile Drive Edgeville	Greensboro
GF5155	House 2023 Textile Drive Edgeville	Greensboro
GF5156	House 2111 Textile Drive Edgeville	Greensboro
GF5157	House 2120 Textile Drive Edgeville	Greensboro
GF5158	Commercial Building 2139 Textile Drive Edgeville	Greensboro
GF5159	House 1326 Tucker Street Edgeville	Greensboro
GF5160	House 1406 Tucker Street Edgeville	Greensboro
GF5161	House 1400 Tucker Street Edgeville	Greensboro
GF5162	House 1500 Tucker Street Edgeville	Greensboro
GF5163	House 1510 Tucker Street Edgeville	Greensboro
GF5164	House 1511 Tucker Street Edgeville	Greensboro
GF5165	House 1517 Tucker Street Edgeville	Greensboro
GF5166	House 1521 Tucker Street Edgeville	Greensboro
GF5167	House 1523 Tucker Street Edgeville	Greensboro
GF5168	House 1524 Tucker Street Edgeville	Greensboro
GF5169	House 1528 Tucker Street Edgeville	Greensboro
GF5170	House 1530 Tucker Street Edgeville	Greensboro

Friday, August 29, 2008 Page 14 of 67

GF5171	House 1532 Tucker Street Edgeville	Greensboro
GF5172	House 1533 Tucker Street Edgeville	Greensboro
GF5173	House 1601 Tucker Street Edgeville	Greensboro
GF5174	House 1604 Tucker Street Edgeville	Greensboro
GF5175	House 1605 Tucker Street Edgeville	Greensboro
GF5176	House 1607 Tucker Street Edgeville	Greensboro
GF5177	House 1610 Tucker Street Edgeville	Greensboro
GF5178	House 2115 Byrd Street Jonesboro	Greensboro
GF5179	House 2118 Byrd Street Jonesboro	Greensboro
GF5180	House 2122 Byrd Street Jonesboro	Greensboro
GF5181	House 2124 Byrd Street Jonesboro	Greensboro
GF5182	House 2305 Charlotte Street Jonesboro	Greensboro
GF5183	House 2311 Charlotte Street Jonesboro	Greensboro
GF5184	House 2312 Charlotte Street Jonesboro	Greensboro
GF5185	House 2314 Charlotte Street Jonesboro	Greensboro
GF5186	House 2316 Charlotte Street Jonesboro	Greensboro
GF5187	House 1713 Ryan Street Edgeville	Greensboro
GF5188	Apartment Building 2411 Charlotte Street Jonesboro	Greensboro
GF5189	House 2419 Charlotte Street Jonesboro	Greensboro
GF5190	House 119 Huffman Street Jonesboro	Greensboro

Friday, August 29, 2008 Page 15 of 67

GF5191	House 201 Huffman Street Jonesboro	Greensboro
GF5192	House 203 Huffman Street Jonesboro	Greensboro
GF5193	House 206 Huffman Street Jonesboro	Greensboro
GF5194	House 207 Huffman Street Jonesboro	Greensboro
GF5195	House 208 Huffman Street Jonesboro	Greensboro
GF5196	House 209 Huffman Street Jonesboro	Greensboro
GF5197	House 210 Huffman Street Jonesboro	Greensboro
GF5198	House 216 Huffman Street Edgeville	Greensboro
GF5199	House 217 Huffman Street Jonesboro	Greensboro
GF5200	House 300 Huffman Street Jonesboro	Greensboro
GF5201	House 302 Huffman Street Jonesboro	Greensboro
GF5202	House 304 Huffman Street Jonesboro	Greensboro
GF5203	House 306 Huffman Street Jonesboro	Greensboro
GF5204	House 307 Huffman Street Jonesboro	Greensboro
GF5205	House 310 Huffman Street Jonesboro	Greensboro
GF5206	House 311 Huffman Street Jonesboro	Greensboro
GF5207	House 407 Huffman Street Jonesboro	Greensboro
GF5208	House 2001 Lutheran Street Jonesboro	Greensboro
GF5209	House 2012 Lutheran Street Jonesboro	Greensboro
GF5210	House 212 Marshall Street Jonesboro	Greensboro

Friday, August 29, 2008 Page 16 of 67

GF5211	House 213 Marshall Street Jonesboro	Greensboro
GF5212	House 217 Marshall Street Jonesboro	Greensboro
GF5213	House 402 Marshall Street Jonesboro	Greensboro
GF5214	House 404 Marshall Street Jonesboro	Greensboro
GF5215	House 1800 Ryan Street Edgeville	Greensboro
GF5216	House 3005 Lacy Avenue Bessemer	Greensboro
GF5217	House 3007 Lacy Avenue Bessemer	Greensboro
GF5218	House 3001 Kentwood Street Bessemer	Greensboro
GF5219	House 3003 Kentwood Street Bessemer	Greensboro
GF5220	House 103 Huffine Mill Road Bessemer	Greensboro
GF5221	Commercial Building 3206 E. Bessemer Avenue Bessemer	Greensboro
GF5222	House 903 Foushee Street Bessemer	Greensboro
GF5223	House 921 Foushee Street Bessemer	Greensboro
GF5224	House 1010 Foushee Street Bessemer	Greensboro
GF5225	House 3402 Alton Street Bessemer	Greensboro
GF5226	House 3404 Alton Street Bessemer	Greensboro
GF5227		
	House 3406 Alton Street Bessemer	Greensboro
GF5228		Greensboro Greensboro
GF5228 GF5229	3406 Alton Street Bessemer House	

Friday, August 29, 2008 Page 17 of 67

GF5231	House 2411 E. Bessemer Avenue Bessemer	Greensboro
GF5232	House 2611 E. Bessemer Avenue Bessemer	Greensboro
GF5233	House 2615 E. Bessemer Avenue Bessemer	Greensboro
GF5234	House 2703 E. Bessemer Avenue Bessemer	Greensboro
GF5235	House 2705 E. Bessemer Avenue Bessemer	Greensboro
GF5236	House 2707 E. Bessemer Avenue Bessemer	Greensboro
GF5237	House 2801 E. Bessemer Avenue Bessemer	Greensboro
GF5238	House 2803 E. Bessemer Avenue Bessemer	Greensboro
GF5239	House 2809 E. Bessemer Avenue Bessemer	Greensboro
GF5240	House 2821 E. Bessemer Avenue Bessemer	Greensboro
GF5241	House 2905 E. Bessemer Avenue Bessemer	Greensboro
GF5242	House 3001 E. Bessemer Avenue Bessemer	Greensboro
GF5243	Commercial Building 3008 E. Bessemer Avenue Bessemer	Greensboro
GF5244	House 3004 E. Bessemer Avenue Bessemer	Greensboro
GF5245	House 3000 E. Bessemer Avenue Bessemer	Greensboro
GF5246	House 2910 E. Bessemer Avenue Bessemer	Greensboro
GF5247	House 2906 E. Bessemer Avenue Bessemer	Greensboro
GF5248	House 2904 E. Bessemer Avenue Bessemer	Greensboro
GF5249	House 2902 E. Bessemer Avenue Bessemer	Greensboro
GF5250	House 2900-A E. Bessemer Avenue Bessemer	Greensboro

Friday, August 29, 2008 Page 18 of 67

GF5251	House 2802 E. Bessemer Avenue Bessemer	Greensboro
GF5252	House 2716 E. Bessemer Avenue Bessemer	Greensboro
GF5253	House 2714 E. Bessemer Avenue Bessemer	Greensboro
GF5254	House 2712 E. Bessemer Avenue Bessemer	Greensboro
GF5255	House 2708 E. Bessemer Avenue Bessemer	Greensboro
GF5256	House 2702 E. Bessemer Avenue Bessemer	Greensboro
GF5257	House 2700 E. Bessemer Avenue Bessemer	Greensboro
GF5258	House 2504 E. Bessemer Avenue Bessemer	Greensboro
GF5259	House 2416 E. Bessemer Avenue Bessemer	Greensboro
GF5260	House 3605 Busic Avenue Bessemer	Greensboro
GF5261	House 3609 Busic Avenue Bessemer	Greensboro
GF5262	House 3600 Calumet Place Bessemer	Greensboro
GF5263	House 3605 Calumet Place Bessemer	Greensboro
GF5264	House 3607 Calumet Street Bessemer	Greensboro
GF5265	House 3520 Calumet Place Bessemer	Greensboro
GF5266	House 3302 Delancy Street Bessemer	Greensboro
GF5267	Duplex 3404 Delancy Street Bessemer	Greensboro
GF5268	House 3602 Delancy Street Bessemer	Greensboro
GF5269	House 3604 Delancy Street Bessemer	Greensboro
GF5270	House 3606 Delancy Street Bessemer	Greensboro

Friday, August 29, 2008 Page 19 of 67

GF5271	House 3607 Delancy Street Bessemer	Greensboro
GF5272	House 3608 Delancy Street Bessemer	Greensboro
GF5273	House 3609 Delancy Street Bessemer	Greensboro
GF5274	House 3616 Delancy Street Bessemer	Greensboro
GF5275	House 3702 Delancy Street Bessemer	Greensboro
GF5276	House 3704 Delancy Street Bessemer	Greensboro
GF5277	House 602 Elwell Avenue Bessemer	Greensboro
GF5278	House 804 Elwell Avenue Bessemer	Greensboro
GF5279	House 807 Elwell Avenue Bessemer	Greensboro
GF5280	House 808 Elwell Avenue Bessemer	Greensboro
GF5281	House 812 Elwell Avenue Bessemer	Greensboro
GF5282	House 900 Elwell Avenue Bessemer	Greensboro
GF5283	House 905 Elwell Avenue Bessemer	Greensboro
GF5284	House 906 Elwell Avenue Bessemer	Greensboro
GF5285	Commercial Building 907 Elwell Avenue Bessemer	Greensboro
GF5286	House 908 Elwell Avenue Bessemer	Greensboro
GF5287	House 910 Elwell Avenue Bessemer	Greensboro
GF5288	House 911 Elwell Avenue Bessemer	Greensboro
GF5289	House 1300 Elwell Avenue Bessemer	Greensboro
GF5290	House 1301 Elwell Avenue Bessemer	Greensboro

Friday, August 29, 2008 Page 20 of 67

GF5291	House 1304 Elwell Avenue Bessemer	Greensboro
GF5292	House 1305 Elwell Avenue Bessemer	Greensboro
GF5293	House 1306 Elwell Avenue Bessemer	Greensboro
GF5294	House 912 Hern Avenue Bessemer	Greensboro
GF5295	House 911 Hern Avenue Bessemer	Greensboro
GF5296	House 915 Hern Avenue Bessemer	Greensboro
GF5297	House 1001 Hern Avenue Bessemer	Greensboro
GF5298	House 1003 Hern Avenue Bessemer	Greensboro
GF5299	House 1004 Hern Avenue Bessemer	Greensboro
GF5300	House 1005 Hern Avenue Bessemer	Greensboro
GF5301	House 1010 Hern Avenue Bessemer	Greensboro
GF5302	House 107 Holt Avenue Bessemer	Greensboro
GF5303	House 109 Holt Avenue Bessemer	Greensboro
GF5304	House 203 Holt Avenue Bessemer	Greensboro
GF5305	House 205 Holt Avenue Bessemer	Greensboro
GF5306	House 301 Holt Avenue Bessemer	Greensboro
GF5307	House 304 Holt Avenue Bessemer	Greensboro
GF5308	House 317 Holt Avenue Bessemer	Greensboro
GF5309	House 401-A Holt Avenue Bessemer	Greensboro
GF5310	House 407 Holt Avenue Bessemer	Greensboro

Friday, August 29, 2008 Page 21 of 67

GF5311	House 502 Holt Avenue Bessemer	Greensboro
GF5312	House 503 Holt Avenue Bessemer	Greensboro
GF5313	House 406 Lowdermilk Street Bessemer	Greensboro
GF5314	House 411 Lowdermilk Street Bessemer	Greensboro
GF5315	House 2613 E. Market Street Bessemer	Greensboro
GF5316	House 2701 E. Market Street Bessemer	Greensboro
GF5317	House 2703 E. Market Street Bessemer	Greensboro
GF5318	House 2705 E. Market Street Bessemer	Greensboro
GF5319	House 2707 E. Market Street Bessemer	Greensboro
GF5320	House 2721 E. Market Street Bessemer	Greensboro
GF5321	House 2804 E. Market Street Bessemer	Greensboro
GF5322	House 2816 E. Market Street Bessemer	Greensboro
GF5323	Commercial Building 2817 E. Market Street Bessemer	Greensboro
GF5324	House 2907 E. Market Street Bessemer	Greensboro
GF5325	House 2909 E. Market Street Bessemer	Greensboro
GF5326	House 2911 E. Market Street Bessemer	Greensboro
GF5327	House 2923 E. Market Street Bessemer	Greensboro
GF5328	House 2925 E. Market Street Bessemer	Greensboro
GF5329	House 2927 E. Market Street Bessemer	Greensboro
GF5330	House 2928 E. Market Street Bessemer	Greensboro

Friday, August 29, 2008 Page 22 of 67

GF5331	House 2930 E. Market Street Bessemer	Greensboro
GF5332	House 3001 E. Market Street Bessemer	Greensboro
GF5333	House 106 Penn Place Bessemer	Greensboro
GF5334	House 202 Penn Place Bessemer	Greensboro
GF5335	House 205 Penn Place Bessemer	Greensboro
GF5336	House 300 Penn Place Bessemer	Greensboro
GF5337	House 407 Pine Street Bessemer	Greensboro
GF5338	House 408 Pine Street Bessemer	Greensboro
GF5339	House 409 Pine Street Bessemer	Greensboro
GF5340	House 410 Pine Street Bessemer	Greensboro
GF5341	House 500 Pine Street Bessemer	Greensboro
GF5342	House 507 Pine Street Bessemer	Greensboro
GF5343	House 508 Pine Street Bessemer	Greensboro
GF5344	House 510 Pine Street Bessemer	Greensboro
GF5345	House 520 Pine Street Bessemer	Greensboro
GF5346	House 3501 Power Street Bessemer	Greensboro
GF5347	House 3505 Power Street Bessemer	Greensboro
GF5348	House 3509 Power Street Bessemer	Greensboro
GF5349	House 699 Rollins Street Bessemer	Greensboro
GF5350	House 701 Rollins Street Bessemer	Greensboro

Friday, August 29, 2008 Page 23 of 67

GF5351	House 201 Sykes Avenue Bessemer	Greensboro
GF5352	House 203 Sykes Avenue Bessemer	Greensboro
GF5353	House 204 Sykes Avenue Bessemer	Greensboro
GF5354	House 400 Sykes Avenue Bessemer	Greensboro
GF5355	House 401 Sykes Avenue Bessemer	Greensboro
GF5356	House 403 Sykes Avenue Bessemer	Greensboro
GF5357	House 405 Sykes Avenue Bessemer	Greensboro
GF5358	House 408 Sykes Avenue Bessemer	Greensboro
GF5359	House 604 Sykes Avenue Bessemer	Greensboro
GF5360	House 606 Sykes Avenue Bessemer	Greensboro
GF5361	Commercial Building 610 Sykes Avenue Bessemer	Greensboro
GF5362	House 611 Sykes Avenue Bessemer	Greensboro
GF5363	House 700 Sykes Avenue Bessemer	Greensboro
GF5364	House 809 Sykes Avenue Bessemer	Greensboro
GF5365	House 912 Elwell Avenue Bessemer	Greensboro
GF5366	House 1013 Elwell Avenue Bessemer	Greensboro
GF5367	House 1015 Elwell Avenue Bessemer	Greensboro
GF5368	House 1100 Elwell Avenue Bessemer	Greensboro
GF5369	House 1104 Elwell Avenue Bessemer	Greensboro
GF5370	House 1107 Elwell Avenue Bessemer	Greensboro

Friday, August 29, 2008 Page 24 of 67

GF5371	House 1112 Elwell Avenue Bessemer	Greensboro
GF5372	House 1113 Elwell Avenue Bessemer	Greensboro
GF5373	House 1200 Elwell Avenue Bessemer	Greensboro
GF5374	House 1206 Elwell Avenue Bessemer	Greensboro
GF5375	House 1601 Trogdon Street Piedmont Heights	Greensboro
GF5376	House 1609 Trogdon Street Piedmont Heights	Greensboro
GF5377	House 1612 Trogdon Street Piedmont Heights	Greensboro
GF5378	House 1613 Trogdon Street Piedmont Heights	Greensboro
GF5379	House 1616 Trogdon Street Piedmont Heights	Greensboro
GF5380	House 1619 Trogdon Street Piedmont Heights	Greensboro
GF5381	House 1701 Trogdon Street Piedmont Heights	Greensboro
GF5382	House 1001 Hampton Street Westerwood	Greensboro
GF5383	House 1003 Hampton Street Westerwood	Greensboro
GF5384	House 1005 Hampton Street Westerwood	Greensboro
GF5385	House 1007 Hampton Street Westerwood	Greensboro
GF5386	House 1009 Hampton Street Westerwood	Greensboro
GF5387	House 1002 Guilford Avenue Westerwood	Greensboro
GF5388	House 1000 Guilford Avenue Westerwood	Greensboro
GF5389	House 810 Guilford Avenue Westerwood	Greensboro
GF5390	House 806 Guilford Avenue Westerwood	Greensboro

Friday, August 29, 2008 Page 25 of 67

GF5391	House 804-B Guilford Avenue Westerwood	Greensboro
GF5392	House 802 Guilford Avenue Westerwood	Greensboro
GF5393	House 800 Guilford Avenue Westerwood	Greensboro
GF5394	House 710 Guilford Avenue Westerwood	Greensboro
GF5395	House 708 Guilford Avenue Westerwood	Greensboro
GF5396	House 706 Guilford Avenue Westerwood	Greensboro
GF5397	House 612 Guilford Avenue Westerwood	Greensboro
GF5398	House 608 Guilford Avenue Westerwood	Greensboro
GF5399	House 604 Guilford Avenue Westerwood	Greensboro
GF5400	House 600 Guilford Avenue Westerwood	Greensboro
GF5401	House 518 Guilford Avenue Westerwood	Greensboro
GF5402	House 512 Guilford Avenue Westerwood	Greensboro
GF5403	House 510 Guilford Avenue Westerwood	Greensboro
GF5404	House 1010 Guilford Avenue Westerwood	Greensboro
GF5405	House 1008 Guilford Avenue Westerwood	Greensboro
GF5406	House 1006 Guilford Avenue Westerwood	Greensboro
GF5407	House 511 Guilford Avenue Westerwood	Greensboro
GF5408	Apartment Building 515 Guilford Avenue Westerwood	Greensboro
GF5409	House 601 Guilford Avenue Westerwood	Greensboro
GF5410	House 607 Guilford Avenue Westerwood	Greensboro

Friday, August 29, 2008 Page 26 of 67

GF5411	House 907 Guilford Avenue Westerwood	Greensboro
GF5412	House 1015 Guilford Avenue Westerwood	Greensboro
GF5413	House 809 Harrington Street South Greensboro HD Expansion	Greensboro
GF5414	House 804 Harrington Street South Greensboro HD Expansion	Greensboro
GF5415	House 904 Harrington Street South Greensboro HD Expansion	Greensboro
GF5416	House 900 Harrington Street South Greensboro HD Expansion	Greensboro
GF5417	House 807 Mark Place South Greensboro HD Expansion	Greensboro
GF5418	House 806 Mark Place South Greensboro HD Expansion	Greensboro
GF5419	House 808 Mark Place South Greensboro HD Expansion	Greensboro
GF5420	House 1414 Plymouth Street South Greensboro HD Expansion	Greensboro
GF5421	House 1412 Plymouth Street South Greensboro HD Expansion	Greensboro
GF5422	House 1410 Plymouth Street South Greensboro HD Expansion	Greensboro
GF5423	House 1408 Plymouth Street South Greensboro HD Expansion	Greensboro
GF5424	House 1404 Plymouth Street South Greensboro HD Expansion	Greensboro
GF5425	House 305 Murray Street South Greensboro HD Expansion	Greensboro
GF5426	House 308 Murray Street South Greensboro HD Expansion	Greensboro
GF5427	House 310 Murray Street South Greensboro HD Expansion	Greensboro
GF5428	House 312 Murray Street South Greensboro HD Expansion	Greensboro
GF5429	House 315 Murray Street South Greensboro HD Expansion	Greensboro
GF5430	House 316 Murray Street South Greensboro HD Expansion	Greensboro

Friday, August 29, 2008 Page 27 of 67

GF5431	House 317 Murray Street South Greensboro HD Expansion	Greensboro
GF5432	House 323 Murray Street South Greensboro HD Expansion	Greensboro
GF5433	House	Greensboro
GF5434	338 Murray Street South Greensboro HD Expansion Blank	Greensboro
GF5435	1204 Randolph Avenue South Greensboro HD Expansion House	Greensboro
GF5436	1208 Randolph Avenue South Greensboro HD Expansion House	Greensboro
GF5437	1210 Randolph Avenue South Greensboro HD Expansion Church	Greensboro
GF5438	1212 Randolph Avenue South Greensboro HD Expansion House	Greensboro
GF5439	1219 Randolph Avenue South Greensboro HD Expansion House	Greensboro
GF5440	1223 Randolph Avenue South Greensboro HD Expansion House	Greensboro
GF5441	1227 Randolph Avenue South Greensboro HD Expansion House	Greensboro
GF5442	1231 Randolph Avenue South Greensboro HD Expansion Church	Greensboro
GF5443	1237 Randolph Avenue South Greensboro HD Expansion House	Greensboro
GF5444	1239 Randolph Avenue South Greensboro HD Expansion House	Greensboro
GF5445	1241 Randolph Avenue South Greensboro HD Expansion House	Greensboro
GF5446	1216 Randolph Avenue South Greensboro HD Expansion House	Greensboro
GF5447	1218 Randolph Avenue South Greensboro HD Expansion House	Greensboro
GF5448	1220 Randolph Avenue South Greensboro HD Expansion House	Greensboro
GF5449	1304 Randolph Avenue South Greensboro HD Expansion House	Greensboro
GF5450	1306 Randolph Avenue South Greensboro HD Expansion House	Greensboro
	1308 Randolph Avenue South Greensboro HD Expansion	

Friday, August 29, 2008 Page 28 of 67

GF5451	House		Greensboro
	•	South Greensboro HD Expansion	
GF5452	House 1307 Randolph Avenue	South Greensboro HD Expansion	Greensboro
GF5453	House	South Groundedto IID Empandion	Greensboro
G1 5 155		South Greensboro HD Expansion	Greensooro
GF5454	House 1302 Randolph Avenue	South Greensboro HD Expansion	Greensboro
GF5455	House	•	Greensboro
	1301 Randolph Avenue	South Greensboro HD Expansion	
GF5456	House		Greensboro
	1303 Randolph Avenue	South Greensboro HD Expansion	
GF5457	House 1400 Randolph Avenue	South Greensboro HD Expansion	Greensboro
GF5458	House		Greensboro
	1403 Randolph Avenue	South Greensboro HD Expansion	
GF5459	House		Greensboro
	-	South Greensboro HD Expansion	
GF5460	House		Greensboro
~~~	-	South Greensboro HD Expansion	~ .
GF5461	House	South Casanshara IID Evennsian	Greensboro
CE5462	-	South Greensboro HD Expansion	Carrahana
GF5462	House 1407 Randolph Avenue	South Greensboro HD Expansion	Greensboro
GF5463	House	South Greensboro TiD Expansion	Greensboro
GF3403		South Greensboro HD Expansion	Greensooro
GF5464	House	Soun Greenscore III Empunsion	Greensboro
G13101		South Greensboro HD Expansion	Greensooro
GF5465	House	•	Greensboro
		South Greensboro HD Expansion	
GF5466	House		Greensboro
	1417 Randolph Avenue	South Greensboro HD Expansion	
GF5467	House		Greensboro
	1501 Randolph Avenue	South Greensboro HD Expansion	
GF5468	House		Greensboro
	1503 Randolph Avenue	South Greensboro HD Expansion	
GF5469	House		Greensboro
~~	-	South Greensboro HD Expansion	
GF5470	House		Greensboro
	150/ Kandolph Avenue	South Greensboro HD Expansion	

Friday, August 29, 2008 Page 29 of 67

GF5471	<b>House</b> 1509 Randolph Avenue South Gr	eensboro HD Expansion	Greensboro
GF5472	House 1511 Randolph Avenue South Gr	•	Greensboro
GF5473	House 1101 Martin Luther King Jr Drive	South Greensboro HD Expansion	Greensboro
GF5474	<b>House</b> 1103 Martin Luther King Jr Drive	South Greensboro HD Expansion	Greensboro
GF5475	<b>House</b> 1105 Martin Luther King Jr Drive	South Greensboro HD Expansion	Greensboro
GF5476	House 1225 Martin Luther King Jr Drive	South Greensboro HD Expansion	Greensboro
GF5477	House 1229 Martin Luther King Jr Drive	•	Greensboro
GF5478	House 1301 Martin Luther King Jr Drive	•	Greensboro
GF5479	<b>House</b> 1303 Martin Luther King Jr Drive	•	Greensboro
GF5480	<b>House</b> 1305 Martin Luther King Jr Drive		Greensboro
GF5481	<b>House</b> 1307 Martin Luther King Jr Drive	South Greensboro HD Expansion	Greensboro
GF5482	<b>House</b> 1309 Martin Luther King Jr Drive	South Greensboro HD Expansion	Greensboro
GF5483	<b>House</b> 1505 Martin Luther King Jr Drive	South Greensboro HD Expansion	Greensboro
GF5484	<b>House</b> 1507 Martin Luther King Jr Drive	South Greensboro HD Expansion	Greensboro
GF5485	<b>House</b> 1509 Martin Luther King Jr Drive	South Greensboro HD Expansion	Greensboro
GF5486	<b>House</b> 1601 Martin Luther King Jr Drive	South Greensboro HD Expansion	Greensboro
GF5487	<b>House</b> 1603 Martin Luther King Jr Drive	South Greensboro HD Expansion	Greensboro
GF5488	<b>House</b> 1605 Martin Luther King Jr Drive	South Greensboro HD Expansion	Greensboro
GF5489	<b>House</b> 1607 Martin Luther King Jr Drive	South Greensboro HD Expansion	Greensboro
GF5490	<b>House</b> 1709 Martin Luther King Jr Drive	South Greensboro HD Expansion	Greensboro

Friday, August 29, 2008 Page 30 of 67

GF5491	<b>House</b> 1715 Martin Luther King Jr Drive	South Greensboro HD Expansion	Greensboro
GF5492	House 1717 Martin Luther King Jr Drive	-	Greensboro
GF5493	Commercial Building 1719 Martin Luther King Jr Drive	South Greensboro HD Expansion	Greensboro
GF5494	<b>House</b> 1801 Martin Luther King Jr Drive	South Greensboro HD Expansion	Greensboro
GF5495	<b>House</b> 1803 Martin Luther King Jr Drive	South Greensboro HD Expansion	Greensboro
GF5496	<b>House</b> 1807 Martin Luther King Jr Drive	South Greensboro HD Expansion	Greensboro
GF5497	<b>House</b> 1809 Martin Luther King Jr Drive	South Greensboro HD Expansion	Greensboro
GF5498	<b>House</b> 1811 Martin Luther King Jr Drive	South Greensboro HD Expansion	Greensboro
GF5499	<b>House</b> 1813 Martin Luther King Jr Drive	South Greensboro HD Expansion	Greensboro
GF5500	<b>House</b> 1815 Martin Luther King Jr Drive	South Greensboro HD Expansion	Greensboro
GF5501	<b>House</b> 1817 Martin Luther King Jr Drive	South Greensboro HD Expansion	Greensboro
GF5502	<b>House</b> 1819 Martin Luther King Jr Drive	South Greensboro HD Expansion	Greensboro
GF5503	<b>House</b> 1901 Martin Luther King Jr Drive	South Greensboro HD Expansion	Greensboro
GF5504	<b>House</b> 1903 Martin Luther King Jr Drive	South Greensboro HD Expansion	Greensboro
GF5505	<b>House</b> 1905 Martin Luther King Jr Drive	South Greensboro HD Expansion	Greensboro
GF5506	<b>House</b> 1907 Martin Luther King Jr Drive	South Greensboro HD Expansion	Greensboro
GF5507	<b>House</b> 1909 Martin Luther King Jr Drive	South Greensboro HD Expansion	Greensboro
GF5508	<b>House</b> 1913 Martin Luther King Jr Drive	South Greensboro HD Expansion	Greensboro
GF5509	<b>House</b> 2005 Martin Luther King Jr Drive	South Greensboro HD Expansion	Greensboro
GF5510	<b>House</b> 2009 Martin Luther King Jr Drive	South Greensboro HD Expansion	Greensboro

Friday, August 29, 2008 Page 31 of 67

GF5511	<b>House</b> 2011 Martin Luther King Jr Drive	South Greensboro HD Expansion	Greensboro
GF5512	House 2013 Martin Luther King Jr Drive	-	Greensboro
GF5513	House 2015 Martin Luther King Jr Drive	South Greensboro HD Expansion	Greensboro
GF5514	House 2018 Martin Luther King Jr Drive	•	Greensboro
GF5515	<b>House</b> 2012 Martin Luther King Jr Drive	South Greensboro HD Expansion	Greensboro
GF5516	House 2008 Martin Luther King Jr Drive	South Greensboro HD Expansion	Greensboro
GF5517	House 2006 Martin Luther King Jr Drive	•	Greensboro
GF5518	House 2004 Martin Luther King Jr Drive	•	Greensboro
GF5519	House 2002 Martin Luther King Jr Drive	•	Greensboro
GF5520	<b>House</b> 1700 Martin Luther King Jr Drive		Greensboro
GF5521	<b>Church</b> 1606 Martin Luther King Jr Drive	South Greensboro HD Expansion	Greensboro
GF5522	<b>House</b> 1604 Martin Luther King Jr Drive	South Greensboro HD Expansion	Greensboro
GF5523	<b>House</b> 1602 Martin Luther King Jr Drive	South Greensboro HD Expansion	Greensboro
GF5524	<b>House</b> 1600 Martin Luther King Jr Drive	South Greensboro HD Expansion	Greensboro
GF5525	<b>House</b> 1508 Martin Luther King Jr Drive	South Greensboro HD Expansion	Greensboro
GF5526	<b>House</b> 1506 Martin Luther King Jr Drive	South Greensboro HD Expansion	Greensboro
GF5527	<b>House</b> 1502 Martin Luther King Jr Drive	South Greensboro HD Expansion	Greensboro
GF5528	<b>House</b> 1400 Martin Luther King Jr Drive	South Greensboro HD Expansion	Greensboro
GF5529	<b>House</b> 1302 Martin Luther King Jr Drive	South Greensboro HD Expansion	Greensboro
GF5530	<b>House</b> 1230 Martin Luther King Jr Drive	South Greensboro HD Expansion	Greensboro

Friday, August 29, 2008 Page 32 of 67

GF5531	<b>House</b> 1228 Martin Luther King Jr Drive South Greensboro HD Expansion	Greensboro
GF5532	<b>House</b> 1226 Martin Luther King Jr Drive South Greensboro HD Expansion	Greensboro
GF5533	<b>House</b> 1224 Martin Luther King Jr Drive South Greensboro HD Expansion	Greensboro
GF5534	<b>House</b> 1222 Martin Luther King Jr Drive South Greensboro HD Expansion	Greensboro
GF5535	<b>House</b> 302 Bond Street Jasons Ham Town	Greensboro
GF5536	<b>House</b> 300 Bond Street Jasons Ham Town	Greensboro
GF5537	House 230 Bond Street Jasons Ham Town	Greensboro
GF5538	House 228 Bond Street Jasons Ham Town	Greensboro
GF5539	House 223 Bond Street Jasons Ham Town	Greensboro
GF5540	House 222 Bond Street Jasons Ham Town	Greensboro
GF5541	<b>House</b> 219 Bond Street Jasons Ham Town	Greensboro
GF5542	House 218 Bond Street Jasons Ham Town	Greensboro
GF5543	House 214 Bond Street Jasons Ham Town	Greensboro
GF5544	House 210 Bond Street Jasons Ham Town	Greensboro
GF5545	<b>House</b> 321 Charles Street Jasons Ham Town	Greensboro
GF5546	<b>House</b> 320 Charles Street Jasons Ham Town	Greensboro
GF5547	<b>House</b> 318 Charles Street Jasons Ham Town	Greensboro
GF5548	Blank 316 Charles Street Jasons Ham Town	Greensboro
GF5549	House 315 Charles Street Jasons Ham Town	Greensboro
GF5550	House 309 Charles Street Jasons Ham Town	Greensboro

Friday, August 29, 2008 Page 33 of 67

GF5551	<b>House</b> 308 Charles Street Jasons Ham Town	Greensboro
GF5552	<b>House</b> 307 Charles Street Jasons Ham Town	Greensboro
GF5553	<b>House</b> 306 Charles Street Jasons Ham Town	Greensboro
GF5554	<b>House</b> 304 Charles Street Jasons Ham Town	Greensboro
GF5555	<b>House</b> 302 Charles Street Jasons Ham Town	Greensboro
GF5556	<b>House</b> 301 Charles Street Jasons Ham Town	Greensboro
GF5557	<b>House</b> 300 Charles Street Jasons Ham Town	Greensboro
GF5558	<b>House</b> 2805 N. Church Street Jasons Ham Town	Greensboro
GF5559	<b>House</b> 2803 N. Church Street Jasons Ham Town	Greensboro
GF5560	<b>House</b> 2902 N. Church Street Jasons Ham Town	Greensboro
GF5561	<b>House</b> 2904 N. Church Street Jasons Ham Town	Greensboro
GF5562	<b>House</b> 2908 N. Church Street Jasons Ham Town	Greensboro
GF5563	<b>House</b> 3000 N. Church Street Jasons Ham Town	Greensboro
GF5564	<b>House</b> 3002 N. Church Street Jasons Ham Town	Greensboro
GF5565	<b>House</b> 3008 N. Church Street Jasons Ham Town	Greensboro
GF5566	<b>House</b> 3100 N. Church Street Jasons Ham Town	Greensboro
GF5567	<b>House</b> 3102 N. Church Street Jasons Ham Town	Greensboro
GF5568	<b>House</b> 3103 N. Church Street Jasons Ham Town	Greensboro
GF5569	<b>House</b> 3106 N. Church Street Jasons Ham Town	Greensboro
GF5570	<b>House</b> 3110 N. Church Street Jasons Ham Town	Greensboro

Friday, August 29, 2008 Page 34 of 67

GF5571	<b>House</b> 3111 N. Church Street Jasons Ham Town	Greensboro
GF5572	<b>House</b> 313 Fields Street Jasons Ham Town	Greensboro
GF5573	<b>House</b> 312 Fields Street Jasons Ham Town	Greensboro
GF5574	<b>House</b> 309 Fields Street Jasons Ham Town	Greensboro
GF5575	House 221 Fields Street Jasons Ham Town	Greensboro
GF5576	<b>House</b> 219 Fields Street Jasons Ham Town	Greensboro
GF5577	<b>House</b> 215 Fields Street Jasons Ham Town	Greensboro
GF5578	House 213 Fields Street Jasons Ham Town	Greensboro
GF5579	House 3006 Henry Street Jasons Ham Town	Greensboro
GF5580	House 3100 Henry Street Jasons Ham Town	Greensboro
GF5581	House 3110 Henry Street Jasons Ham Town	Greensboro
GF5582	House 3110 Henry Street Jasons Ham Town	Greensboro
GF5583	House 3110 Henry Street Jasons Ham Town	Greensboro
GF5584	House 3118 Henry Street Jasons Ham Town	Greensboro
GF5585	<b>House</b> 3101 Iris Place Jasons Ham Town	Greensboro
GF5586	<b>House</b> 3105 Iris Place Jasons Ham Town	Greensboro
GF5587	House 323 New Street Jasons Ham Town	Greensboro
GF5588	House 321 New Street Jasons Ham Town	Greensboro
GF5589	House 320 New Street Jasons Ham Town	Greensboro
GF5590	<b>House</b> 315 New Street Jasons Ham Town	Greensboro

Friday, August 29, 2008 Page 35 of 67

GF5591	House 314 New Street Jasons Ham Town	Greensboro
GF5592	House 312 New Street Jasons Ham Town	Greensboro
GF5593	House 311 New Street Jasons Ham Town	Greensboro
GF5594	House 1602 McKnight Mill Road Rankin	Greensboro
GF5595	House 1606 McKnight Mill Road Rankin	Greensboro
GF5596	House 1607 McKnight Mill Road Rankin	Greensboro
GF5597	House 1610 McKnight Mill Road Rankin	Greensboro
GF5598	House 1611 McKnight Mill Road Rankin	Greensboro
GF5599	Commercial Building 1616 McKnight Mill Road Rankin	Greensboro
GF5600	House 1618 McKnight Mill Road Rankin	Greensboro
GF5601	House 1704 McKnight Mill Road Rankin	Greensboro
GF5602	<b>House</b> 1708-A McKnight Mill Road Rankin	Greensboro
GF5603	House 1710 McKnight Mill Road Rankin	Greensboro
GF5604	House 1712 McKnight Mill Road Rankin	Greensboro
GF5605	House 1714 McKnight Mill Road Rankin	Greensboro
GF5606	House 1718 McKnight Mill Road Rankin	Greensboro
GF5607	House 1720 McKnight Mill Road Rankin	Greensboro
GF5608	<b>House</b> 1624 Rankin Road Rankin	Greensboro
GF5609	<b>House</b> 1632 Rankin Road Rankin	Greensboro
GF5610	House 1508 Spry Street Rankin	Greensboro

Friday, August 29, 2008 Page 36 of 67

GF5611	House 1510 Spry Street Rankin	Greensboro
GF5612	House 1512 Spry Street Rankin	Greensboro
GF5613	<b>House</b> 3422 Summit Avenue Rankin	Greensboro
GF5614	<b>House</b> 3420 Summit Avenue Rankin	Greensboro
GF5615	<b>House</b> 3419 Summit Avenue Rankin	Greensboro
GF5616	<b>House</b> 3418 Summit Avenue Rankin	Greensboro
GF5617	<b>House</b> 3416 Summit Avenue Rankin	Greensboro
GF5618	<b>House</b> 3415 Summit Avenue Rankin	Greensboro
GF5619	<b>House</b> 3413 Summit Avenue Rankin	Greensboro
GF5620	<b>House</b> 3411 Summit Avenue Rankin	Greensboro
GF5621	<b>House</b> 3406 Summit Avenue Rankin	Greensboro
GF5622	<b>House</b> 3405 Summit Avenue Rankin	Greensboro
GF5623	<b>House</b> 3402 Summit Avenue Rankin	Greensboro
GF5624	<b>House</b> 3400 Summit Avenue Rankin	Greensboro
GF5625	<b>House</b> 1902 Bradford Street McAdoo Heights	Greensboro
GF5626	<b>House</b> 1904 Bradford Street McAdoo Heights	Greensboro
GF5627	<b>House</b> 1906 Bradford Street McAdoo Heights	Greensboro
GF5628	<b>House</b> 1908 Bradford Street McAdoo Heights	Greensboro
GF5629	<b>House</b> 1909 Bradford Street McAdoo Heights	Greensboro
GF5630	<b>House</b> 1911 Bradford Street McAdoo Heights	Greensboro

Friday, August 29, 2008 Page 37 of 67

GF5631	House 1912 Bradford Street McAdoo Heights	Greensboro
GF5632	House 1915 Bradford Street McAdoo Heights	Greensboro
GF5633	House 1917 Bradford Street McAdoo Heights	Greensboro
GF5634	House 1918 Bradford Street McAdoo Heights	Greensboro
GF5635	House 1919 Bradford Street McAdoo Heights	Greensboro
GF5636	House 1923 Bradford Street McAdoo Heights	Greensboro
GF5637	House 1925 Bradford Street McAdoo Heights	Greensboro
GF5638	House 1927 Bradford Street McAdoo Heights	Greensboro
GF5639	House 1601 Buffalo Street McAdoo Heights	Greensboro
GF5640	House 1603 Buffalo Street McAdoo Heights	Greensboro
GF5641	House 1604 Buffalo Street McAdoo Heights	Greensboro
GF5642	House 1605 Buffalo Street McAdoo Heights	Greensboro
GF5643	House 1609 Buffalo Street McAdoo Heights	Greensboro
GF5644	House 1608 Buffalo Street McAdoo Heights	Greensboro
GF5645	House 1610 Buffalo Street McAdoo Heights	Greensboro
GF5646	House 1612 Buffalo Street McAdoo Heights	Greensboro
GF5647	House 1613 Buffalo Street McAdoo Heights	Greensboro
GF5648	House 1701 Buffalo Street McAdoo Heights	Greensboro
GF5649	House 1905 Georgia Street McAdoo Heights	Greensboro
GF5650	<b>House</b> 1906 Georgia Street McAdoo Heights	Greensboro

Friday, August 29, 2008 Page 38 of 67

GF5651	<b>House</b> 2100 N. Elm Street McAdoo Heights	Greensboro
GF5652	<b>House</b> 2103 Georgia Street McAdoo Heights	Greensboro
GF5653	<b>House</b> 2104 Georgia Street McAdoo Heights	Greensboro
GF5654	House 2105 Georgia Street McAdoo Heights	Greensboro
GF5655	House 2108 Georgia Street McAdoo Heights	Greensboro
GF5656	House 2110 Georgia Street McAdoo Heights	Greensboro
GF5657	House 2113 Georgia Street McAdoo Heights	Greensboro
GF5658	House 1918 Golden Gate Drive McAdoo Heights	Greensboro
GF5659	House 1920 Golden Gate Drive McAdoo Heights	Greensboro
GF5660	House 1922 Golden Gate Drive McAdoo Heights	Greensboro
GF5661	House 1924 Golden Gate Drive McAdoo Heights	Greensboro
GF5662	House 1928 Golden Gate Drive McAdoo Heights	Greensboro
GF5663	<b>House</b> 1930 Golden Gate Drive McAdoo Heights	Greensboro
GF5664	<b>House</b> 2000 Golden Gate Drive McAdoo Heights	Greensboro
GF5665	<b>House</b> 2003 Golden Gate Drive McAdoo Heights	Greensboro
GF5666	House 109 Macy Street McAdoo Heights	Greensboro
GF5667	House 111 Macy Street McAdoo Heights	Greensboro
GF5668	House 200 Macy Street McAdoo Heights	Greensboro
GF5669	House 106 E. Newlyn Street McAdoo Heights	Greensboro
GF5670	House 109 E. Newlyn Street McAdoo Heights	Greensboro

Friday, August 29, 2008 Page 39 of 67

GF5671	House 110 E. Newlyn Street McAdoo Heights	Greensboro
GF5672	House 207 E. Newlyn Street McAdoo Heights	Greensboro
GF5673	House 208 E. Newlyn Street McAdoo Heights	Greensboro
GF5674	<b>House</b> 209 E. Newlyn Street McAdoo Heights	Greensboro
GF5675	<b>House</b> 1901 Palm Street McAdoo Heights	Greensboro
GF5676	House 1903 Palm Street McAdoo Heights	Greensboro
GF5677	<b>House</b> 1909 Palm Street McAdoo Heights	Greensboro
GF5678	House 1915 Palm Street McAdoo Heights	Greensboro
GF5679	House 1917 Palm Street McAdoo Heights	Greensboro
GF5680	House 1919 Palm Street McAdoo Heights	Greensboro
GF5681	Church 1921 Palm Street McAdoo Heights	Greensboro
GF5682	<b>House</b> 1704 Roseland Street McAdoo Heights	Greensboro
GF5683	<b>House</b> 1709 Roseland Street McAdoo Heights	Greensboro
GF5684	<b>House</b> 1801 Roseland Street McAdoo Heights	Greensboro
GF5685	<b>House</b> 1803 Roseland Street McAdoo Heights	Greensboro
GF5686	<b>House</b> 1804 Roseland Street McAdoo Heights	Greensboro
GF5687	<b>House</b> 1806 Roseland Street McAdoo Heights	Greensboro
GF5688	<b>House</b> 1901 Roseland Street McAdoo Heights	Greensboro
GF5689	House 102 State Street McAdoo Heights	Greensboro
GF5690	House 104 State Street McAdoo Heights	Greensboro

Friday, August 29, 2008 Page 40 of 67

GF5691	House 208 State Street McAdoo Heights	Greensboro
GF5692	House 210 State Street McAdoo Heights	Greensboro
GF5693	House 608 Tuscaloosa Street Asheboro Street	Greensboro
GF5694	<b>House</b> 704 Tuscaloosa Street Asheboro Street	Greensboro
GF5695	<b>House</b> 703 Tuscaloosa Street Asheboro Street	Greensboro
GF5696	<b>House</b> 706 Tuscaloosa Street Asheboro Street	Greensboro
GF5697	<b>House</b> 705 Tuscaloosa Street Asheboro Street	Greensboro
GF5698	<b>House</b> 709 Tuscaloosa Street Asheboro Street	Greensboro
GF5699	<b>House</b> 634 Martin Luther King Jr Drive Asheboro Street	Greensboro
GF5700	<b>House</b> 700 Martin Luther King Jr Drive Asheboro Street	Greensboro
GF5701	<b>House</b> 705 Martin Luther King Jr Drive Asheboro Street	Greensboro
GF5702	<b>House</b> 707 Martin Luther King Jr Drive Asheboro Street	Greensboro
GF5703	<b>House</b> 709 Martin Luther King Jr Drive Asheboro Street	Greensboro
GF5704	<b>House</b> 711 Martin Luther King Jr Drive Asheboro Street	Greensboro
GF5705	<b>House</b> 716 Martin Luther King Jr Drive Asheboro Street	Greensboro
GF5706	<b>House</b> 800 Martin Luther King Jr Drive Asheboro Street	Greensboro
GF5707	<b>House</b> 907 Martin Luther King Jr Drive Asheboro Street	Greensboro
GF5708	<b>House</b> 1007 Martin Luther King Jr Drive Asheboro Street	Greensboro
GF5709	<b>House</b> 1201 Martin Luther King Jr Drive Asheboro Street	Greensboro
GF5710	<b>House</b> 1402 Martin Luther King Jr Drive Asheboro Street	Greensboro

Friday, August 29, 2008 Page 41 of 67

GF5711	<b>House</b> 1500 Martin Luther King Jr Drive Asheboro Street	Greensboro
GF5712	<b>House</b> 358 Martin Luther King Jr Drive Asheboro Street	Greensboro
GF5713	<b>House</b> 504 Martin Luther King Jr Drive Asheboro Street	Greensboro
GF5714	<b>House</b> 612 Martin Luther King Jr Drive Asheboro Street	Greensboro
GF5715	<b>House</b> 618 Martin Luther King Jr Drive Asheboro Street	Greensboro
GF5716	<b>House</b> 620 Martin Luther King Jr Drive Asheboro Street	Greensboro
GF5717	<b>House</b> 1202 Randolph Avenue Asheboro Street	Greensboro
GF5718	<b>House</b> 1214 Randolph Avenue Asheboro Street	Greensboro
GF5719	<b>House</b> 1500 Randolph Avenue Asheboro Street	Greensboro
GF5720	<b>House</b> 1524 Randolph Avenue Asheboro Street	Greensboro
GF5721	<b>House</b> 1602 Randolph Avenue Asheboro Street	Greensboro
GF5722	<b>House</b> 1603 Randolph Avenue Asheboro Street	Greensboro
GF5723	<b>House</b> 1606 Randolph Avenue Asheboro Street	Greensboro
GF5724	<b>House</b> 1609 Randolph Avenue Asheboro Street	Greensboro
GF5725	<b>House</b> 1610 Randolph Avenue Asheboro Street	Greensboro
GF5726	<b>House</b> 1706 Randolph Avenue Asheboro Street	Greensboro
GF5727	<b>House</b> 600 Ross Avenue Asheboro Street	Greensboro
GF5728	<b>House</b> 604 Ross Avenue Asheboro Street	Greensboro
GF5729	<b>House</b> 605 Ross Avenue Asheboro Street	Greensboro
GF5730	<b>House</b> 700 Ross Avenue Asheboro Street	Greensboro

Friday, August 29, 2008 Page 42 of 67

GF5731	<b>House</b> 718 Ross Avenue Asheboro Street	Greensboro
GF5732	<b>House</b> 720 Ross Avenue Asheboro Street	Greensboro
GF5733	<b>House</b> 804 Ross Avenue Asheboro Street	Greensboro
GF5734	<b>House</b> 807 Ross Avenue Asheboro Street	Greensboro
GF5735	<b>House</b> 711 Ross Avenue Asheboro Street	Greensboro
GF5736	<b>House</b> 707 Ross Avenue Asheboro Street	Greensboro
GF5737	<b>House</b> 113 E. McCulloch Street Asheboro Street	Greensboro
GF5738	<b>House</b> 114 E. McCulloch Street Asheboro Street	Greensboro
GF5739	<b>House</b> 210 E. McCulloch Street Asheboro Street	Greensboro
GF5740	<b>House</b> 214 E. McCulloch Street Asheboro Street	Greensboro
GF5741	<b>House</b> 402 E. McCulloch Street Asheboro Street	Greensboro
GF5742	<b>House</b> 401 E. McCulloch Street Asheboro Street	Greensboro
GF5743	<b>House</b> 402 E. McCulloch Street Asheboro Street	Greensboro
GF5744	<b>House</b> 406 E. McCulloch Street Asheboro Street	Greensboro
GF5745	<b>House</b> 407 E. McCulloch Street Asheboro Street	Greensboro
GF5746	<b>House</b> 410 E. McCulloch Street Asheboro Street	Greensboro
GF5747	<b>House</b> 510 Julian Street Asheboro Street	Greensboro
GF5748	<b>House</b> 512 Julian Street Asheboro Street	Greensboro
GF5749	<b>House</b> 513 Julian Street Asheboro Street	Greensboro
GF5750	<b>House</b> 514 Julian Street Asheboro Street	Greensboro

Friday, August 29, 2008 Page 43 of 67

GF5751	<b>House</b> 515 Julian Street Asheboro Street	Greensboro
GF5752	<b>House</b> 516 Julian Street Asheboro Street	Greensboro
GF5753	<b>House</b> 517 Julian Street Asheboro Street	Greensboro
GF5754	<b>House</b> 518 Julian Street Asheboro Street	Greensboro
GF5755	<b>House</b> 525 Julian Street Asheboro Street	Greensboro
GF5756	<b>House</b> 527 Julian Street Asheboro Street	Greensboro
GF5757	<b>House</b> 531 Julian Street Asheboro Street	Greensboro
GF5758	<b>House</b> 600 Julian Street Asheboro Street	Greensboro
GF5759	<b>House</b> 601 Julian Street Asheboro Street	Greensboro
GF5760	<b>House</b> 603 Julian Street Asheboro Street	Greensboro
GF5761	<b>House</b> 604 Julian Street Asheboro Street	Greensboro
GF5762	<b>House</b> 605 Julian Street Asheboro Street	Greensboro
GF5763	<b>House</b> 606 Julian Street Asheboro Street	Greensboro
GF5764	<b>House</b> 607 Julian Street Asheboro Street	Greensboro
GF5765	<b>House</b> 608 Julian Street Asheboro Street	Greensboro
GF5766	<b>House</b> 610 Julian Street Asheboro Street	Greensboro
GF5767	<b>House</b> 611 Julian Street Asheboro Street	Greensboro
GF5768	<b>House</b> 612 Julian Terrace Asheboro Street	Greensboro
GF5769	<b>House</b> 614 Julian Street Asheboro Street	Greensboro
GF5770	<b>House</b> 616 Julian Street Asheboro Street	Greensboro

Friday, August 29, 2008 Page 44 of 67

GF5771	House 618 Julian Street Asheboro Street	Greensboro
GF5772	<b>House</b> 704 Julian Street Asheboro Street	Greensboro
GF5773	House 708 Julian Street Asheboro Street	Greensboro
GF5774	House 726 Julian Street Asheboro Street	Greensboro
GF5775	House 732 Julian Street Asheboro Street	Greensboro
GF5776	House 733 Julian Street Asheboro Street	Greensboro
GF5777	House 734 Julian Street Asheboro Street	Greensboro
GF5778	House 736 Julian Street Asheboro Street	Greensboro
GF5779	House 818 Pearson Street Asheboro Street	Greensboro
GF5780	House 821 Pearson Street Asheboro Street	Greensboro
GF5781	House 822 Pearson Street Asheboro Street	Greensboro
GF5782	House 825 Pearson Street Asheboro Street	Greensboro
GF5783	House 919 Pearson Street Asheboro Street	Greensboro
GF5784	House 923 Pearson Street Asheboro Street	Greensboro
GF5785	House 925 Pearson Street Asheboro Street	Greensboro
GF5786	House 927 Pearson Street Asheboro Street	Greensboro
GF5787	House 1005 Pearson Street Asheboro Street	Greensboro
GF5788	House 1007 Pearson Street Asheboro Street	Greensboro
GF5789	House 1008 Pearson Street Asheboro Street	Greensboro
GF5790	House 1009 Pearson Street Asheboro Street	Greensboro

Friday, August 29, 2008 Page 45 of 67

GF5791	<b>House</b> 1024 Pearson Street Asheboro Street	Greensboro
GF5792	<b>House</b> 1025 Pearson Street Asheboro Street	Greensboro
GF5793	<b>House</b> 1027 Pearson Street Asheboro Street	Greensboro
GF5794	<b>House</b> 1029 Pearson Street Asheboro Street	Greensboro
GF5795	<b>House</b> 1030 Pearson Street Asheboro Street	Greensboro
GF5796	<b>House</b> 1031 Pearson Street Asheboro Street	Greensboro
GF5797	<b>House</b> 1033 Pearson Street Asheboro Street	Greensboro
GF5798	House 1109 Pearson Street Asheboro Street	Greensboro
GF5799	House 1111 Pearson Street Asheboro Street	Greensboro
GF5800	House 1112 Pearson Street Asheboro Street	Greensboro
GF5801	House 1209 Pearson Street Asheboro Street	Greensboro
GF5802	House 1211 Pearson Street Asheboro Street	Greensboro
GF5803	House 1212 Pearson Street Asheboro Street	Greensboro
GF5804	House 1213 Pearson Street Asheboro Street	Greensboro
GF5805	House 1215 Pearson Street Asheboro Street	Greensboro
GF5806	House 1306 Pearson Street Asheboro Street	Greensboro
GF5807	House 1308 Pearson Street Asheboro Street	Greensboro
GF5808	House 1315 Pearson Street Asheboro Street	Greensboro
GF5809	House 807 Cranbrook Drive Pomona Mill	Greensboro
GF5810	House 809 Cranbrook Drive Pomona Mill	Greensboro

Friday, August 29, 2008 Page 46 of 67

GF5811	<b>House</b> 810 Cranbrook Drive Pomona Mill	Greensboro
GF5812	<b>House</b> 811 Cranbrook Drive Pomona Mill	Greensboro
GF5813	<b>House</b> 813 Cranbrook Drive Pomona Mill	Greensboro
GF5814	<b>House</b> 907 Cranbrook Drive Pomona Mill	Greensboro
GF5815	<b>House</b> 908 Cranbrook Drive Pomona Mill	Greensboro
GF5816	<b>House</b> 909 Cranbrook Drive Pomona Mill	Greensboro
GF5817	<b>House</b> 910 Cranbrook Drive Pomona Mill	Greensboro
GF5818	<b>House</b> 912 Cranbrook Drive Pomona Mill	Greensboro
GF5819	<b>House</b> 913 Cranbrook Drive Pomona Mill	Greensboro
GF5820	<b>House</b> 917 Cranbrook Drive Pomona Mill	Greensboro
GF5821	<b>House</b> 919 Cranbrook Drive Pomona Mill	Greensboro
GF5822	House 1001 Cranbrook Drive Pomona Mill	Greensboro
GF5823	<b>House</b> 1003 Cranbrook Drive Pomona Mill	Greensboro
GF5824	House 1006 Cranbrook Drive Pomona Mill	Greensboro
GF5825	<b>House</b> 1005 Cranbrook Drive Pomona Mill	Greensboro
GF5826	House 1007 Cranbrook Drive Pomona Mill	Greensboro
GF5827	House 1008 Cranbrook Drive Pomona Mill	Greensboro
GF5828	House 1010 Cranbrook Drive Pomona Mill	Greensboro
GF5829	<b>House</b> 1011 Cranbrook Drive Pomona Mill	Greensboro
GF5830	<b>House</b> 1013 Cranbrook Drive Pomona Mill	Greensboro

Friday, August 29, 2008 Page 47 of 67

GF5831	<b>House</b> 805 Rucker Street Pomona Mill	Greensboro
GF5832	<b>House</b> 807 Rucker Street Pomona Mill	Greensboro
GF5833	<b>House</b> 809 Rucker Street Pomona Mill	Greensboro
GF5834	House 811 Rucker Street Pomona Mill	Greensboro
GF5835	<b>House</b> 813 Rucker Street Pomona Mill	Greensboro
GF5836	<b>House</b> 815 Rucker Street Pomona Mill	Greensboro
GF5837	<b>House</b> 912 Rucker Street Pomona Mill	Greensboro
GF5838	<b>House</b> 602 Merritt Drive Pomona Mill	Greensboro
GF5839	<b>House</b> 606 Merritt Drive Pomona Mill	Greensboro
GF5840	<b>House</b> 608 Merritt Drive Pomona Mill	Greensboro
GF5841	<b>House</b> 910 Merritt Drive Pomona Mill	Greensboro
GF5842	<b>House</b> 918 Merritt Drive Pomona Mill	Greensboro
GF5843	<b>House</b> 1002 Merritt Drive Pomona Mill	Greensboro
GF5844	<b>House</b> 1003 Merritt Drive Pomona Mill	Greensboro
GF5845	<b>House</b> 1007 Merritt Drive Pomona Mill	Greensboro
GF5846	<b>House</b> 1014 Merritt Drive Pomona Mill	Greensboro
GF5847	<b>House</b> 1015 Merritt Drive Pomona Mill	Greensboro
GF5848	House 1018 Merritt Drive Pomona Mill	Greensboro
GF5849	<b>House</b> 728 Julian Street Asheboro Street	Greensboro
GF5850	<b>House</b> 1203 Gordon Street White Oak	Greensboro

Friday, August 29, 2008 Page 48 of 67

GF5851	<b>House</b> 1209 Gordon Street White Oak	Greensboro
GF5852	<b>House</b> 1213 Gordon Street White Oak	Greensboro
GF5853	<b>House</b> 1215 Gordon Street White Oak	Greensboro
GF5854	<b>House</b> 1205 Eleventh Street White Oak	Greensboro
GF5855	<b>House</b> 1209 Eleventh Street White Oak	Greensboro
GF5856	<b>House</b> 1202 Twelfth Street White Oak	Greensboro
GF5857	<b>House</b> 1204 Twelfth Street White Oak	Greensboro
GF5858	<b>House</b> 1205 Twelfth Street White Oak	Greensboro
GF5859	<b>House</b> 1207 Twelfth Street White Oak	Greensboro
GF5860	<b>House</b> 1208 Twelfth Street White Oak	Greensboro
GF5861	<b>House</b> 1210 Twelfth Street White Oak	Greensboro
GF5862	<b>House</b> 1100 Sixteenth Street White Oak	Greensboro
GF5863	<b>House</b> 1102 Sixteenth Street White Oak	Greensboro
GF5864	<b>House</b> 1103 Sixteenth Street White Oak	Greensboro
GF5865	<b>House</b> 1105 Sixteenth Street White Oak	Greensboro
GF5866	<b>House</b> 1107 Sixteenth Street White Oak	Greensboro
GF5867	<b>House</b> 1201 Sixteenth Street White Oak	Greensboro
GF5868	<b>House</b> 1213 Sixteenth Street White Oak	Greensboro
GF5869	<b>House</b> 1500 Seventeenth Street White Oak	Greensboro
GF5870	<b>House</b> 1501 Seventeenth Street White Oak	Greensboro

Friday, August 29, 2008 Page 49 of 67

GF5871	<b>House</b> 1502 Seventeenth Street White Oak	Greensboro
GF5872	<b>House</b> 1513 Seventeenth Street White Oak	Greensboro
GF5873	<b>House</b> 1501 Eighteenth Street White Oak	Greensboro
GF5874	<b>House</b> 1513 Eighteenth Street White Oak	Greensboro
GF5875	<b>House</b> 1405 Nineteenth Street White Oak	Greensboro
GF5876	<b>House</b> 1415 Nineteenth Street White Oak	Greensboro
GF5877	<b>House</b> 1416 Nineteenth Street White Oak	Greensboro
GF5878	<b>House</b> 1417 Nineteenth Street White Oak	Greensboro
GF5879	House 1419 Nineteenth Street White Oak	Greensboro
GF5880	House 1421 Nineteenth Street White Oak	Greensboro
GF5881	House 1503 Nineteenth Street White Oak	Greensboro
GF5882	<b>House</b> 1416 Twentieth Street White Oak	Greensboro
GF5883	<b>House</b> 1417 Twentieth Street White Oak	Greensboro
GF5884	<b>House</b> 1506 Twentieth Street White Oak	Greensboro
GF5885	<b>House</b> 1507 Twentieth Street White Oak	Greensboro
GF5886	<b>House</b> 1508 Twentieth Street White Oak	Greensboro
GF5887	House 1511 Twentieth Street White Oak	Greensboro
GF5888	House 1303 Bogart Street Proximity	Greensboro
GF5889	House 1304 Bogart Street Proximity	Greensboro
GF5890	House 901 Martin Luther King Jr Drive Asheboro Street	Greensboro

Friday, August 29, 2008 Page 50 of 67

GF5891	House 1306 Bogart Street Proximity	Greensboro
GF5892	House 1307 Bogart Street Proximity	Greensboro
GF5893	House 1403 Bogart Street Proximity	Greensboro
GF5894	House 1405 Bogart Street Proximity	Greensboro
GF5895	House 1407 Bogart Street Proximity	Greensboro
GF5896	House 1409 Bogart Street Proximity	Greensboro
GF5897	House 1411 Bogart Street Proximity	Greensboro
GF5898	House 1300 Cypress Street Proximity	Greensboro
GF5899	House 1302 Cypress Street Proximity	Greensboro
GF5900	House 1303 Cypress Street Proximity	Greensboro
GF5901	House 1304 Cypress Street Proximity	Greensboro
GF5902	House 1305 Cypress Street Proximity	Greensboro
GF5903	House 1306 Cypress Street Proximity	Greensboro
GF5904	House 1307 Cypress Street Proximity	Greensboro
GF5905	Commercial Building 1308 Cypress Street Proximity	Greensboro
GF5906	House 1309 Cypress Street Proximity	Greensboro
GF5907	House 1310 Cypress Street Proximity	Greensboro
GF5908	House 904 Merritt Drive Pomona Mill	Greensboro
GF5909	House 224 Bond Street Jasons Ham Town	Greensboro
GF5910	House 1311 Cypress Street Proximity	Greensboro

Friday, August 29, 2008 Page 51 of 67

GF5911	House 1313 Cypress Street Proximity	Greensboro
GF5912	House 1314 Cypress Street Proximity	Greensboro
GF5913	House 1316 Cypress Street Proximity	Greensboro
GF5914	House 1317 Cypress Street Proximity	Greensboro
GF5915	House 1402 Cypress Street Proximity	Greensboro
GF5916	House 1403 Cypress Street Proximity	Greensboro
GF5917	House 1406 Cypress Street Proximity	Greensboro
GF5918	House 1408 Cypress Street Proximity	Greensboro
GF5919	House 1229 Fairview Street Proximity	Greensboro
GF5920	Commercial Building 1304 Fairview Street Proximity	Greensboro
GF5921	House 1305 Fairview Street Proximity	Greensboro
GF5922	House 1401 Fairview Street Proximity	Greensboro
GF5923	<b>House</b> 1402 Fairview Street Proximity	Greensboro
GF5924	<b>House</b> 1404 Fairview Street Proximity	Greensboro
GF5925	<b>House</b> 1407 Fairview Street Proximity	Greensboro
GF5926	<b>House</b> 1409 Fairview Street Proximity	Greensboro
GF5927	House 1410 Fairview Street Proximity	Greensboro
GF5928	House 1411 Fairview Street Proximity	Greensboro
GF5929	House 1412 Fairview Street Proximity	Greensboro
GF5930	House 1414 Fairview Street Proximity	Greensboro

Friday, August 29, 2008 Page 52 of 67

GF5931	House 1416 Fairview Street	Proximity	Greensboro
GF5932	<b>House</b> 1417 Fairview Street	Proximity	Greensboro
GF5933	<b>House</b> 1419 Fairview Street	Proximity	Greensboro
GF5934	<b>House</b> 1420 Fairview Street	Proximity	Greensboro
GF5935	<b>House</b> 1503 Fairview Street	Proximity	Greensboro
GF5936	<b>House</b> 1504 Fairview Street	Proximity	Greensboro
GF5937	<b>House</b> 1505 Fairview Street	Proximity	Greensboro
GF5938	<b>House</b> 1507 Fairview Street	Proximity	Greensboro
GF5939	<b>House</b> 1509 Fairview Street	Proximity	Greensboro
GF5940	<b>House</b> 1511 Fairview Street	Proximity	Greensboro
GF5941	<b>House</b> 1601 Fairview Street	Proximity	Greensboro
GF5942	<b>House</b> 1603 Fairview Street	Proximity	Greensboro
GF5943	<b>House</b> 1605 Fairview Street	Proximity	Greensboro
GF5944	<b>House</b> 1607 Fairview Street	Proximity	Greensboro
GF5945	<b>House</b> 1609 Fairview Street	Proximity	Greensboro
GF5946	<b>House</b> 1611 Fairview Street	Proximity	Greensboro
GF5947	<b>House</b> 1613 Fairview Street	Proximity	Greensboro
GF5948	<b>House</b> 1615 Fairview Street	Proximity	Greensboro
GF5949	<b>House</b> 1617 Fairview Street	Proximity	Greensboro
GF5950	<b>House</b> 1619 Fairview Street	Proximity	Greensboro

Friday, August 29, 2008 Page 53 of 67

GF5951	<b>House</b> 1200 Homeland Avenue Proximity	Greensboro
GF5952	House 1201 Homeland Avenue Proximity	Greensboro
GF5953	House 1202 Homeland Avenue Proximity	Greensboro
GF5954	House 1203 Homeland Avenue Proximity	Greensboro
GF5955	House 1204 Homeland Avenue Proximity	Greensboro
GF5956	House 1205 Homeland Avenue Proximity	Greensboro
GF5957	House 1206 Homeland Avenue Proximity	Greensboro
GF5958	House 1210 Homeland Avenue Proximity	Greensboro
GF5959	House 1211 Homeland Avenue Proximity	Greensboro
GF5960.	House 1212 Homeland Avenue Proximity	Greensboro
GF5961	<b>House</b> 1213 Homeland Avenue Proximity	Greensboro
GF5962	House 1214 Homeland Avenue Proximity	Greensboro
GF5963	<b>House</b> 1215 Homeland Avenue Proximity	Greensboro
GF5964	House 1216 Homeland Avenue Proximity	Greensboro
GF5965	House 1301 Maple Street Proximity	Greensboro
GF5966	House 1302 Maple Street Proximity	Greensboro
GF5967	House 1303 Maple Street Proximity	Greensboro
GF5968	House 1305 Maple Street Proximity	Greensboro
GF5969	House 1306 Maple Street Proximity	Greensboro
GF5970	House 1307 Maple Street Proximity	Greensboro

Friday, August 29, 2008 Page 54 of 67

GF5971	House 1310 Maple Street Proximity	Greensboro
GF5972	House 1311 Maple Street Proximity	Greensboro
GF5973	House 1312 Maple Street Proximity	Greensboro
GF5974	House 1313 Maple Street Proximity	Greensboro
GF5975	<b>House</b> 1314 Maple Street Proximity	Greensboro
GF5976	<b>House</b> 1316 Maple Street Proximity	Greensboro
GF5977	<b>House</b> 1400 Maple Street Proximity	Greensboro
GF5978	<b>House</b> 1403 Maple Street Proximity	Greensboro
GF5979	<b>House</b> 1404 Maple Street Proximity	Greensboro
GF5980	<b>House</b> 1405 Maple Street Proximity	Greensboro
GF5981	<b>House</b> 1406 Maple Street Proximity	Greensboro
GF5982	<b>House</b> 1407 Maple Street Proximity	Greensboro
GF5983	<b>House</b> 1408 Maple Street Proximity	Greensboro
GF5984	<b>House</b> 1409 Maple Street Proximity	Greensboro
GF5985	<b>House</b> 1411 Maple Street Proximity	Greensboro
GF5986	<b>House</b> 1412 Maple Street Proximity	Greensboro
GF5987	<b>House</b> 1414 Maple Street Proximity	Greensboro
GF5988	Commercial Building 1500 Maple Street Proximity	Greensboro
GF5989	<b>House</b> 1501 Maple Street Proximity	Greensboro
GF5990	<b>House</b> 1502 Maple Street Proximity	Greensboro

Friday, August 29, 2008 Page 55 of 67

GF5991	House 1503 Maple Street Proximity	Greensboro
GF5992	House 1504 Maple Street Proximity	Greensboro
GF5993	<b>House</b> 1200 Park Avenue Proximity	Greensboro
GF5994	Commercial Building 1202 Park Avenue Proximity	Greensboro
GF5995	<b>House</b> 1204 Park Avenue Proximity	Greensboro
GF5996	<b>House</b> 1206 Park Avenue Proximity	Greensboro
GF5997	<b>House</b> 1208 Park Avenue Proximity	Greensboro
GF5998	<b>House</b> 1210 Park Avenue Proximity	Greensboro
GF5999	<b>House</b> 1212 Park Avenue Proximity	Greensboro
GF6000	<b>House</b> 1214 Park Avenue Proximity	Greensboro
GF6001	<b>House</b> 1500 Upland Drive Proximity	Greensboro
GF6002	<b>House</b> 1502 Upland Drive Proximity	Greensboro
GF6003	<b>House</b> 1504 Upland Drive Proximity	Greensboro
GF6004	<b>House</b> 1506 Upland Drive Proximity	Greensboro
GF6005	<b>House</b> 1507 Upland Drive Proximity	Greensboro
GF6006	<b>House</b> 1508 Upland Drive Proximity	Greensboro
GF6007	<b>House</b> 1509 Upland Drive Proximity	Greensboro
GF6008	<b>House</b> 1510 Upland Drive Proximity	Greensboro
GF6009	<b>House</b> 1511 Upland Drive Proximity	Greensboro
GF6010	<b>House</b> 1512 Upland Drive Proximity	Greensboro

Friday, August 29, 2008 Page 56 of 67

GF6011	<b>House</b> 1513 Upland Drive Proximity	Greensboro
GF6012	<b>House</b> 1514 Upland Drive Proximity	Greensboro
GF6013	House 1619 Upland Drive Proximity	Greensboro
GF6014	House 1620 Upland Drive Proximity	Greensboro
GF6015	House 1501 Trogdon Street Piedmont Heights	Greensboro
GF6016	House 1513 Trogdon Street Piedmont Heights	Greensboro
GF6017	House 1515 Trogdon Street Piedmont Heights	Greensboro
GF6018	House 1519 Trogdon Street Piedmont Heights	Greensboro
GF6019	House 3009 E. Bessemer Avenue Bessemer	Greensboro
GF6020	House 3003 E. Bessemer Avenue Bessemer	Greensboro
GF6021	House 1605 Trogdon Street Piedmont Heights	Greensboro
GF6022	House 2407 Charlotte Street Jonesboro	Greensboro
GF6023	House 1515 Upland Drive Proximity	Greensboro
GF6024	House 4241 United Street Highland Park West	Greensboro
GF6025	House 104 Kemp Road W. Hamilton Lakes	Greensboro
GF6026	House 102 Kemp Road W. Hamilton Lakes	Greensboro
GF6027	House 4306 Starmount Drive Hamilton Lakes	Greensboro
GF6028	House 722 Cannon Road Hamilton Lakes	Greensboro
GF6029	House 724 Cannon Road Hamilton Lakes	Greensboro
GF6030	House 4209 Henderson Road Hamilton Lakes	Greensboro

Friday, August 29, 2008 Page 57 of 67

GF6031	House 4208 Henderson Road Hamilton Lakes	Greensboro
GF6032	<b>House</b> 3907 Henderson Road Hamilton Lakes	Greensboro
GF6033	House 1207-A Lakewood Drive Hamilton Lakes	Greensboro
GF6034	<b>House</b> 4707 W. Friendly Avenue Hamilton Lakes	Greensboro
GF6035	<b>House</b> 2510 Lafayette Avenue Browntown	Greensboro
GF6036	<b>House</b> 2508 Lafayette Avenue Browntown	Greensboro
GF6037	<b>House</b> 2320 Lafayette Avenue Browntown	Greensboro
GF6038	<b>House</b> 2316 Lafayette Avenue Browntown	Greensboro
GF6039	House 2312 Lafayette Avenue Browntown	Greensboro
GF6040	<b>House</b> 2310 Lafayette Avenue Browntown	Greensboro
GF6041	<b>House</b> 2308 Lafayette Avenue Browntown	Greensboro
GF6042	<b>House</b> 1004 W. Cornwallis Drive Browntown	Greensboro
GF6043	<b>House</b> 2307 Lafayette Avenue Browntown	Greensboro
GF6044	<b>House</b> 2309 Lafayette Avenue Browntown	Greensboro
GF6045	<b>House</b> 2313 Lafayette Avenue Browntown	Greensboro
GF6046	<b>House</b> 2317 Lafayette Avenue Browntown	Greensboro
GF6047	<b>House</b> 2319 Lafayette Avenue Browntown	Greensboro
GF6048	<b>House</b> 1512 IIndependence Road Kirkwood	Greensboro
GF6049	<b>House</b> 2003 IIndependence Road Kirkwood	Greensboro
GF6050	<b>House</b> 1513 Colonial Avenue Kirkwood	Greensboro

Friday, August 29, 2008 Page 58 of 67

GF6051	<b>House</b> 2204 S. Benbow Road Benbow Road	Greensboro
GF6052	<b>House</b> 2202 S. Benbow Road Benbow Road	Greensboro
GF6053	House 2200 S. Benbow Road Benbow Road	Greensboro
GF6054	House 2104 S. Benbow Road Benbow Road	Greensboro
GF6055	House 2102 S. Benbow Road Benbow Road	Greensboro
GF6056	House 2000 S. Benbow Road Benbow Road	Greensboro
GF6057	House 1900 S. Benbow Road Benbow Road	Greensboro
GF6058	House 1810 S. Benbow Road Benbow Road	Greensboro
GF6059	House 1506 S. Benbow Road Benbow Road	Greensboro
GF6060	House 1500 S. Benbow Road Benbow Road	Greensboro
GF6061	House 1709 S. Benbow Road Benbow Road	Greensboro
GF6062	House 2007 S. Benbow Road Benbow Road	Greensboro
GF6063	House 2009 S. Benbow Road Benbow Road	Greensboro
GF6064	<b>House</b> 2201 S. Benbow Road Benbow Road	Greensboro
GF6065	Kindred Hospital Commercial Building 2401 SouthSide Blvd. Benbow Road	Greensboro
GF6066	<b>House</b> 2219 Lakeland Road Benbow Road	Greensboro
GF6067	<b>House</b> 1802 Carlton Avenue Benbow Road	Greensboro
GF6068	House 1814 Curry Street Benbow Road	Greensboro
GF6069	House 807 Oxford Street Benbow Road	Greensboro
GF6070	<b>House</b> 1202 Stephens Street Benbow Road	Greensboro

Friday, August 29, 2008 Page 59 of 67

GF6071	House 1112 Stephens Street Benbow Road	Greensboro
GF6072	House 2318 Maple Street Revolution	Greensboro
GF6073	House 2316 Maple Street Revolution	Greensboro
GF6074	House 2314 Maple Street Revolution	Greensboro
GF6075	House 2312 Maple Street Revolution	Greensboro
GF6076	House 2310 Maple Street Revolution	Greensboro
GF6077	House 2308 Maple Street Revolution	Greensboro
GF6078	House 2306 Maple Street Revolution	Greensboro
GF6079	House 2304 Maple Street Revolution	Greensboro
GF6080	House 2302 Maple Street Revolution	Greensboro
GF6081	House 2300 Maple Street Revolution	Greensboro
GF6082	House 4243 United Street Highland Park West	Greensboro
GF6083	House 2216 Maple Street Revolution	Greensboro
GF6084	<b>House</b> 2214 Maple Street Revolution	Greensboro
GF6085	House 2206 Maple Street Revolution	Greensboro
GF6086	House 2204 Maple Street Revolution	Greensboro
GF6087	House 2207 Maple Street Revolution	Greensboro
GF6088	House 2209 Maple Street Revolution	Greensboro
GF6089	House 2211 Maple Street Revolution	Greensboro
GF6090	House 2213 Maple Street Revolution	Greensboro

Friday, August 29, 2008 Page 60 of 67

GF6091	House 2215 Maple Street Revolution	Greensboro
GF6092	House 2217 Maple Street Revolution	Greensboro
GF6093.	House 2301 Maple Street Revolution	Greensboro
GF6094	Commercial Building 2303 Maple Street Revolution	Greensboro
GF6095	House 2305 Maple Street Revolution	Greensboro
GF6096	House 2309 Maple Street Revolution	Greensboro
GF6097	House 2311 Maple Street Revolution	Greensboro
GF6098	House 2317 Maple Street Revolution	Greensboro
GF6099	House 1206 Colonial Avenue Kirkwood	Greensboro
GF6100	House 2320 Kirkpatrick Place Browntown	Greensboro
GF6101	House 2316 Kirkpatrick Place Browntown	Greensboro
GF6102	House 2315 Kirkpatrick Place Browntown	Greensboro
GF6103	House 2317 Kirkpatrick Place Browntown	Greensboro
GF6104	House 2321 Kirkpatrick Place Browntown	Greensboro
GF6105	<b>House</b> 2410 Dellwood Drive Kirkwood	Greensboro
GF6106	<b>House</b> 2009 Dellwood Drive Kirkwood	Greensboro
GF6107	<b>House</b> 2301 Fairfield Avenue Kirkwood	Greensboro
GF6108	<b>House</b> 2020 Rosecrest Drive Kirkwood	Greensboro
GF6109	<b>House</b> 2015 Roanoke Drive Kirkwood	Greensboro
GF6110	<b>House</b> 2016 Roanoke Drive Kirkwood	Greensboro

Friday, August 29, 2008 Page 61 of 67

GF6111	<b>House</b> 1905 Fernwood Drive	Kirkwood	Greensboro
GF6112	<b>House</b> 2001 Fernwood Drive	Kirkwood	Greensboro
GF6113	<b>House</b> 2013 Fernwood Drive	Kirkwood	Greensboro
GF6114	<b>House</b> 2015 Fernwood Drive	Kirkwood	Greensboro
GF6115	<b>House</b> 2017 Fernwood Drive	Kirkwood	Greensboro
GF6116	House 2020 Fernwood Drive	Kirkwood	Greensboro
GF6117	<b>House</b> 2010 Fernwood Drive		Greensboro
GF6118	House 2006 Fernwood Drive		Greensboro
GF6119	House 2002 Fernwood Drive		Greensboro
GF6120	House 1906 Fernwood Drive		Greensboro
GF6121	House 1607 Buffalo Street M	∕IcAdoo Heights	Greensboro
GF6122	<b>House</b> 2412 Lawndale Drive	-	Greensboro
GF6123	<b>House</b> 2408 Lawndale Drive	Browntown	Greensboro
GF6124	<b>House</b> 2322 Lawndale Drive	Browntown	Greensboro
GF6125	<b>House</b> 2320 Lawndale Drive	Browntown	Greensboro
GF6126	<b>House</b> 2316 Lawndale Drive	Browntown	Greensboro
GF6127	<b>House</b> 2312 Lawndale Drive	Browntown	Greensboro
GF6128	<b>House</b> 2308 Lawndale Drive	Browntown	Greensboro
GF6129	<b>House</b> 2304 Lawndale Drive	Browntown	Greensboro
GF6130	<b>House</b> 2300 Lawndale Drive	Browntown	Greensboro

Friday, August 29, 2008 Page 62 of 67

GF6131	<b>House</b> 2302 Lawndale Drive Browntown	Greensboro
GF6132	<b>House</b> 2017 Bluemont Drive Browntown	Greensboro
GF6133	<b>House</b> 1406 W. Cornwallis Drive Browntown	Greensboro
GF6134	<b>House</b> 1404 W. Cornwallis Drive Browntown	Greensboro
GF6135	<b>House</b> 1306 W. Cornwallis Drive Browntown	Greensboro
GF6136	<b>House</b> 1304 W. Cornwallis Drive Browntown	Greensboro
GF6137	<b>House</b> 1100 W. Cornwallis Drive Browntown	Greensboro
GF6138	<b>House</b> 910 W. Cornwallis Drive Browntown	Greensboro
GF6139	<b>House</b> 906 W. Cornwallis Drive Browntown	Greensboro
GF6140	<b>House</b> 902 W. Cornwallis Drive Browntown	Greensboro
GF6141	<b>House</b> 830 W. Cornwallis Drive Browntown	Greensboro
GF6142	<b>House</b> 1106 Hill Street Latham Park	Greensboro
GF6143	<b>House</b> 1123 Parish Street Latham Park	Greensboro
GF6144	House 1219 Grayland Street Latham Park	Greensboro
GF6145	<b>House</b> 1107 Briarcliff Road Latham Park	Greensboro
GF6146	<b>House</b> 1370 Seminole Drive Lake Daniel	Greensboro
GF6147	<b>House</b> 1407 Garland Drive Lake Daniel	Greensboro
GF6148	<b>House</b> 802 Twyckenham Drive Lake Daniel	Greensboro
GF6149	House 1500 Marion Street Piedmont Heights	Greensboro
GF6150	House 1508 Oak Street Piedmont Heights	Greensboro

Friday, August 29, 2008 Page 63 of 67

GF6151	<b>House</b> 1119 Van Wert Street Piedmont Heights	Greensboro
GF6152	House 1008 Fuller Street Piedmont Heights	Greensboro
GF6153	<b>House</b> 1506 Holbrook Street Piedmont Heights	Greensboro
GF6154	House 1500 Elwood Avenue Piedmont Heights	Greensboro
GF6155	House 1500 Grove Street Piedmont Heights	Greensboro
GF6156	House 4206 Harvard Avenue Highland Park West	Greensboro
GF6157	House 106 Lehigh Street Highland Park West	Greensboro
GF6158	<b>House</b> 4209 Princeton Avenue Highland Park West	Greensboro
GF6159	<b>House</b> 625 Martin Luther King Jr Drive Asheboro Street	Greensboro
GF6160	<b>House</b> 640 Martin Luther King Jr Drive Asheboro Street	Greensboro
GF6161	<b>House</b> 336 Martin Luther King Jr Drive Asheboro Street	Greensboro
GF6162	House 1401 Martin Luther King Jr Drive Asheboro Street	Greensboro
GF6163	Caldwell School 503 Martin Luther King Jr Drive Asheboro Street	Greensboro
GF6164	<b>House</b> 815 Pearson Street Asheboro Street	Greensboro
GF6165	<b>House</b> 809 Pearson Street Asheboro Street	Greensboro
GF6166	<b>House</b> 810 Pearson Street Asheboro Street	Greensboro
GF6167	<b>House</b> 803 Pearson Street Asheboro Street	Greensboro
GF6168	<b>House</b> 706 Martin Luther King Jr Drive Asheboro Street	Greensboro
GF6169	House 724 Julian Street Asheboro Street	Greensboro
GF6170	<b>Church</b> 350 Martin Luther King Jr Drive Asheboro Street	Greensboro

Friday, August 29, 2008 Page 64 of 67

GF6171	<b>GFD Hose Co. #4 Fire House</b> 414 Martin Luther King Jr Drive Asheboro Street	Greensboro
GF6172	House 805 Aladdin Street Pomona Mill	Greensboro
GF6173	<b>House</b> 806 Aladdin Street Pomona Mill	Greensboro
GF6174	<b>House</b> 807 Aladdin Street Pomona Mill	Greensboro
GF6175	<b>House</b> 808 Aladdin Street Pomona Mill	Greensboro
GF6176	<b>House</b> 809 Aladdin Street Pomona Mill	Greensboro
GF6177	<b>House</b> 810 Aladdin Street Pomona Mill	Greensboro
GF6178	House 811 Aladdin Street Pomona Mill	Greensboro
GF6179	House 812 Aladdin Street Pomona Mill	Greensboro
GF6180	<b>House</b> 813 Aladdin Street Pomona Mill	Greensboro
GF6181	House 814 Aladdin Street Pomona Mill	Greensboro
GF6182	<b>House</b> 815 Aladdin Street Pomona Mill	Greensboro
GF6183	<b>House</b> 816 Aladdin Street Pomona Mill	Greensboro
GF6184	<b>House</b> 3700 Causey Street Pomona Mill	Greensboro
GF6185	House 3702 Causey Street Pomona Mill	Greensboro
GF6186	House 3703 Causey Street Pomona Mill	Greensboro
GF6187	House 3704 Causey Street Pomona Mill	Greensboro
GF6188	House 3706 Causey Street Pomona Mill	Greensboro
GF6189	House 3708 Causey Street Pomona Mill	Greensboro
GF6190	House 3710 Causey Street Pomona Mill	Greensboro

Friday, August 29, 2008 Page 65 of 67

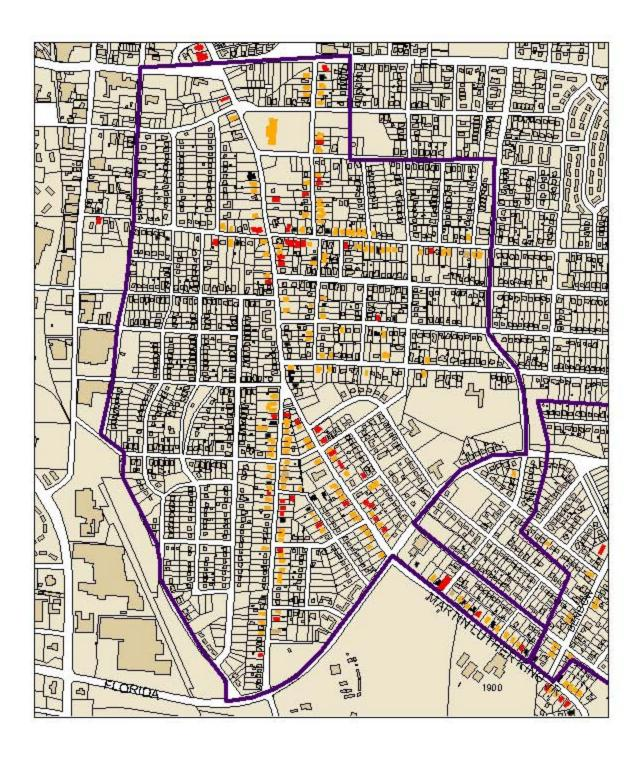
GF6191	<b>House</b> 3800 Causey Street Pomona Mill	Greensboro
GF6192	House 3804 Causey Street Pomona Mill	Greensboro
GF6193	<b>House</b> 3806 Causey Street Pomona Mill	Greensboro
GF6194	<b>House</b> 3808 Causey Street Pomona Mill	Greensboro
GF6195	<b>House</b> 3810 Causey Street Pomona Mill	Greensboro
GF6196	<b>House</b> 3609 Brevard Street Pomona Mill	Greensboro
GF6197	<b>House</b> 3607 Brevard Street Pomona Mill	Greensboro
GF6198	<b>House</b> 700 Cranbrook Drive Pomona Mill	Greensboro
GF6199	<b>House</b> 701 Cranbrook Drive Pomona Mill	Greensboro
GF6200	<b>House</b> 702 Cranbrook Drive Pomona Mill	Greensboro
GF6201	<b>House</b> 703 Cranbrook Drive Pomona Mill	Greensboro
GF6202	<b>House</b> 704 Cranbrook Drive Pomona Mill	Greensboro
GF6203	<b>House</b> 705 Cranbrook Drive Pomona Mill	Greensboro
GF6204	<b>House</b> 806 Cranbrook Drive Pomona Mill	Greensboro
GF6205	<b>House</b> 3707 Hewitt Street Pomona Mill	Greensboro
GF6206	<b>House</b> 3708 Hewitt Street Pomona Mill	Greensboro
GF6207	<b>House</b> 3805 Hewitt Street Pomona Mill	Greensboro
GF6208	<b>House</b> 3905 Hewitt Street Pomona Mill	Greensboro
GF6209	<b>House</b> 3911 Hewitt Street Pomona Mill	Greensboro
GF6210	House 3912 Hewitt Street Pomona Mill	Greensboro

Friday, August 29, 2008 Page 66 of 67


GF6211	<b>House</b> 608 Coapman Street Pomona Mill	Greensboro
GF6212	<b>House</b> 604 Coapman Street Pomona Mill	Greensboro
GF6213	<b>House</b> 600 Coapman Street Pomona Mill	Greensboro
GF6214	<b>House</b> 1219 Homeland Avenue Proximity	Greensboro
GF6215	<b>House</b> 3713 Brevard Street Pomona Mill	Greensboro
GF6216	<b>House</b> 3611 Brevard Street Pomona Mill	Greensboro
GF6217	<b>House</b> 1703 Buffalo Street McAdoo Heights	Greensboro
GF6218	House 1002 Blunt Street Pomona Mill	Greensboro
GF6219	<b>House</b> 1004 Blunt Street Pomona Mill	Greensboro
GF6220	House 1006 Blunt Street Pomona Mill	Greensboro
GF6221	House 1008 Blunt Street Pomona Mill	Greensboro
GF6222	<b>House</b> 1110 Pearson Street Asheboro Street	Greensboro
GF6223	House 2218 Maple Street Revolution	Greensboro

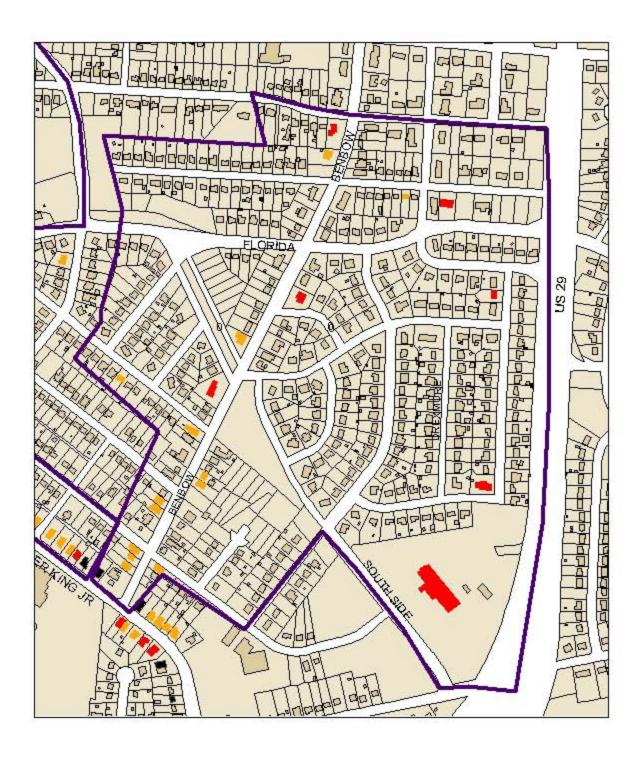
Friday, August 29, 2008 Page 67 of 67

#### Appendix C Maps of Phase I-b Survey Areas Shaded by Integrity

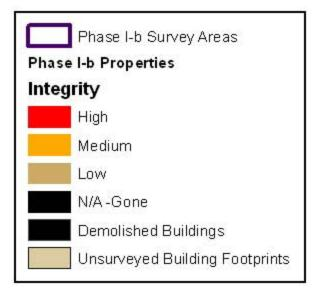


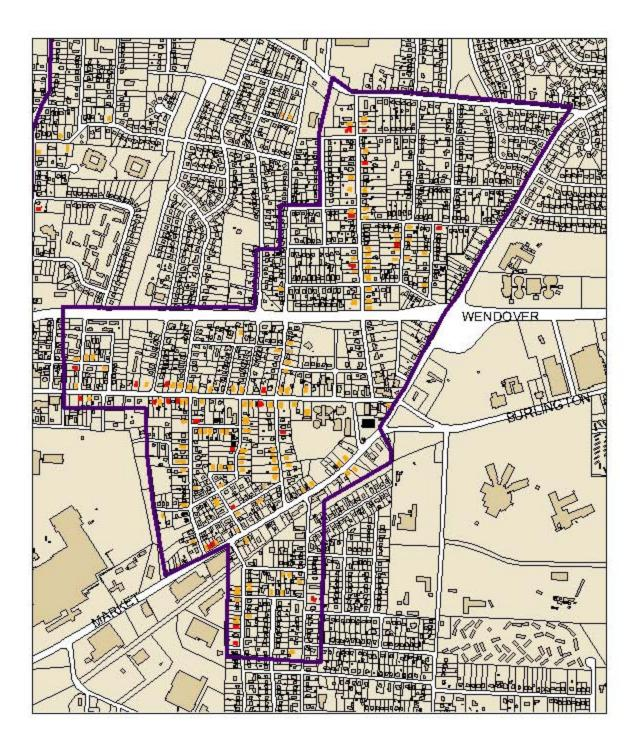
# Asheboro Street/ South Greensboro Survey Area






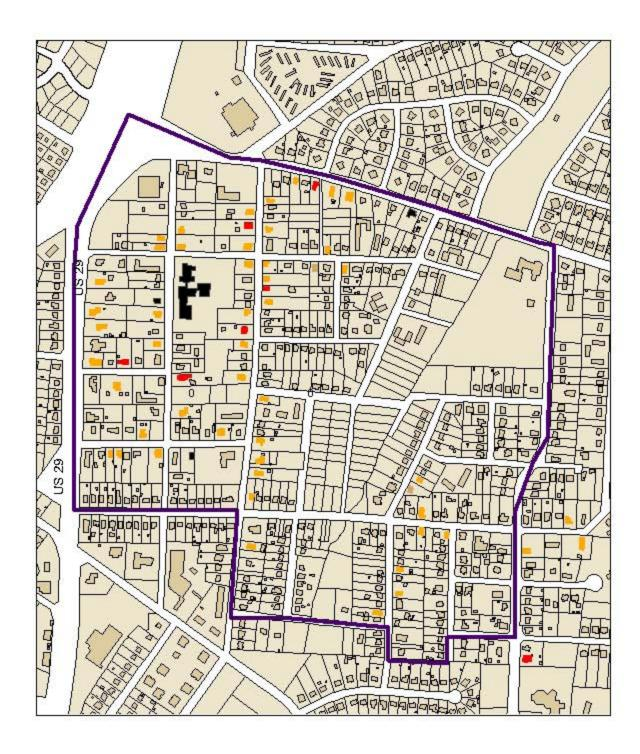
#### Benbow Road Survey Area





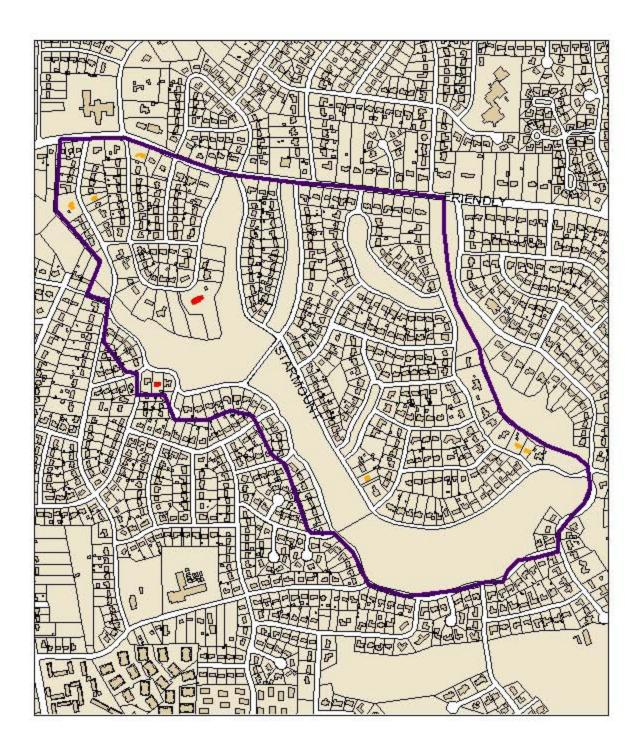
#### Bessemer Survey Area



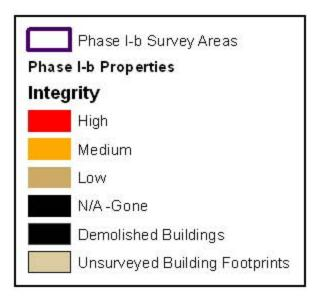


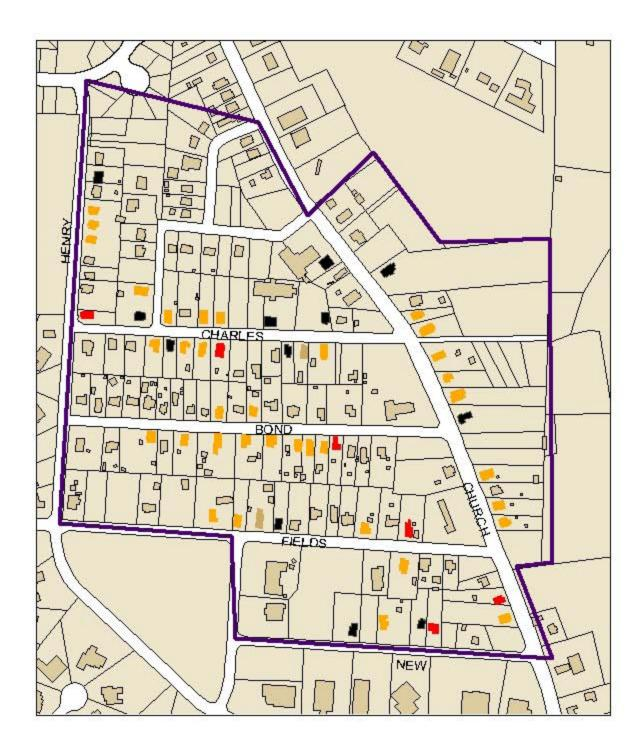
#### Edgeville Survey Area






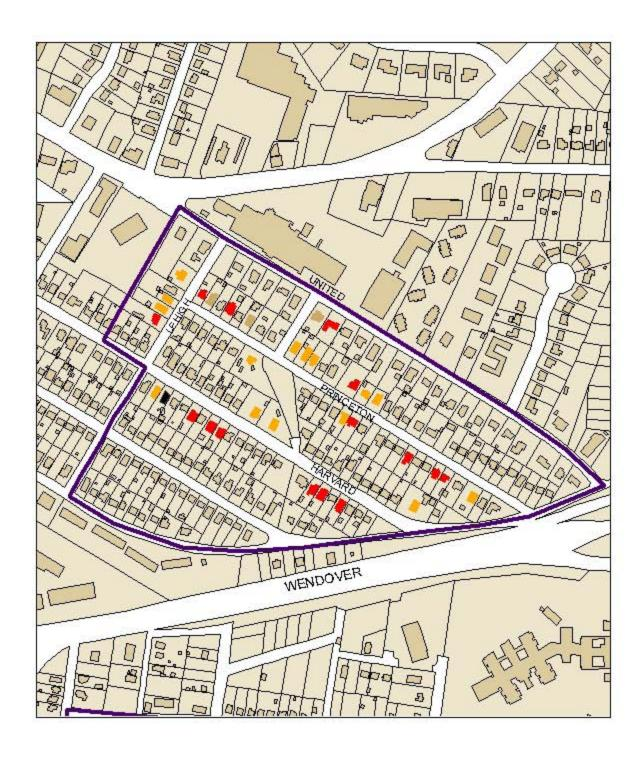
## Hamilton Lakes Survey Area



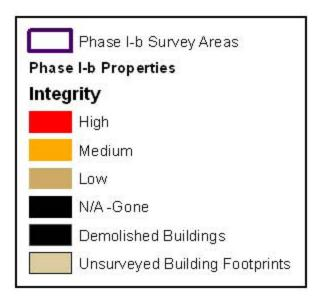


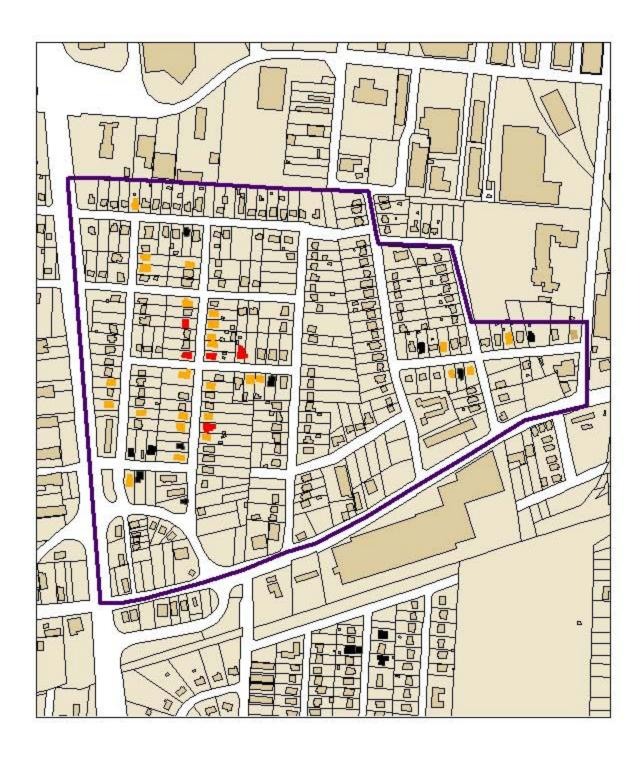
# Ham Town Survey Area






## Highland Park West Survey Area



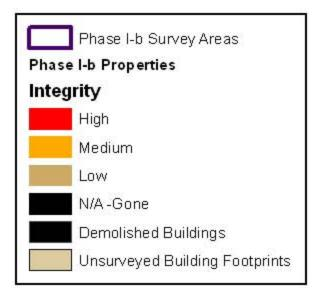


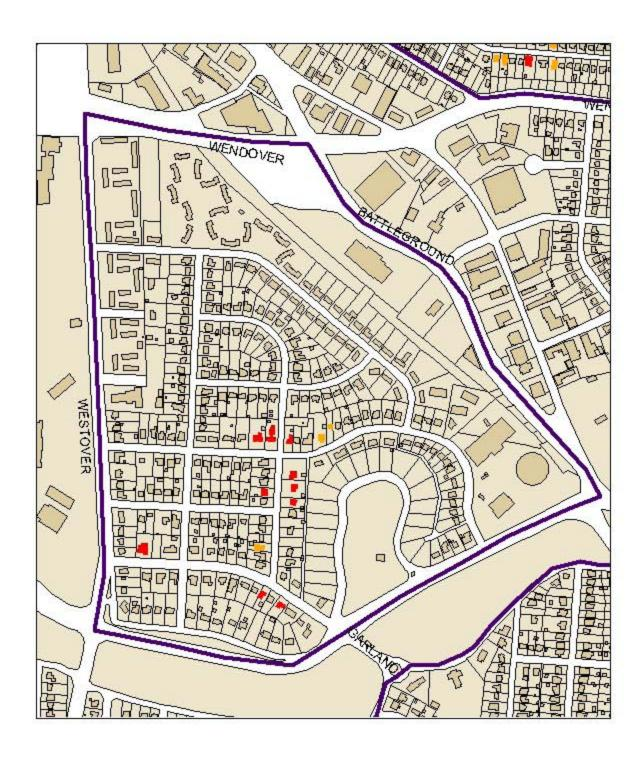
## Jonesboro Survey Area






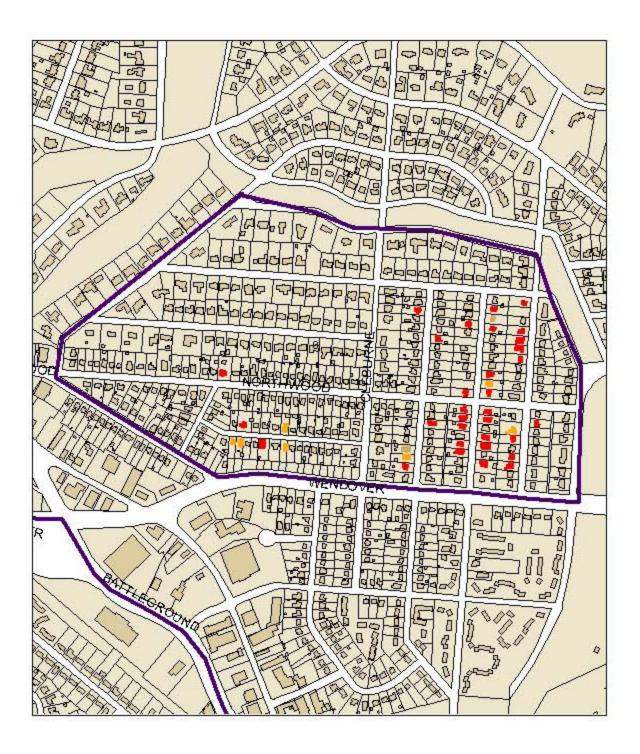
## Kirkwood/Browntown Survey Area






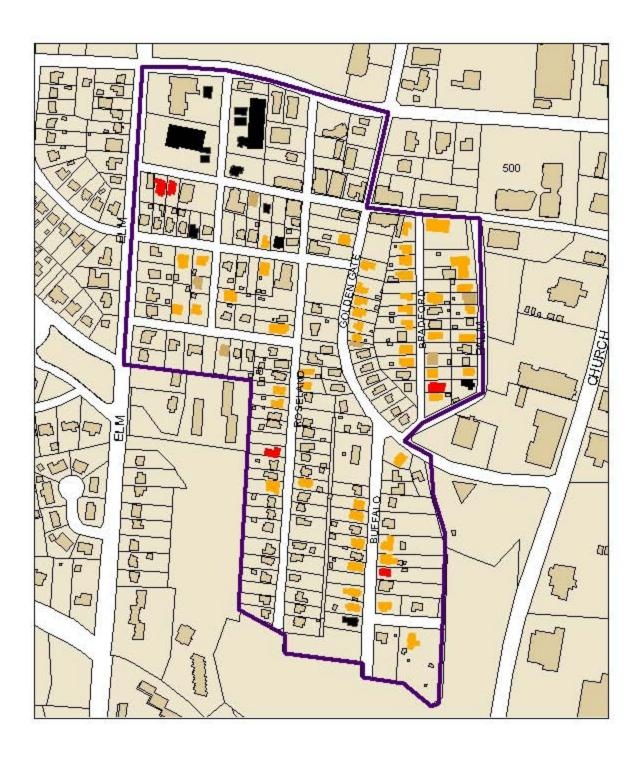
# Lake Daniel Survey Area






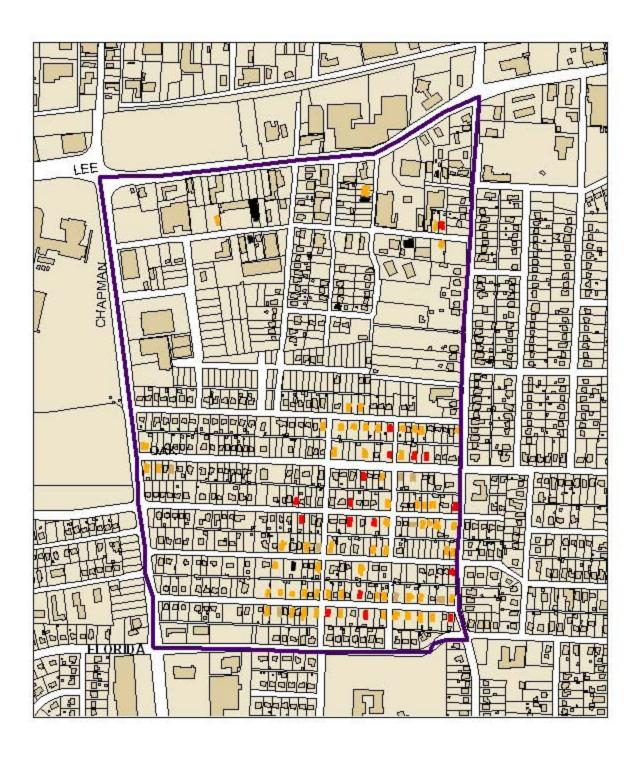
## Latham Park Survey Area



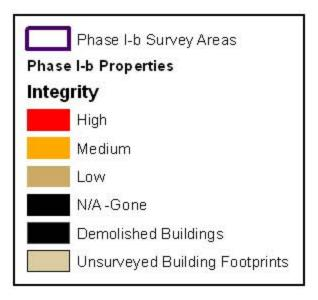


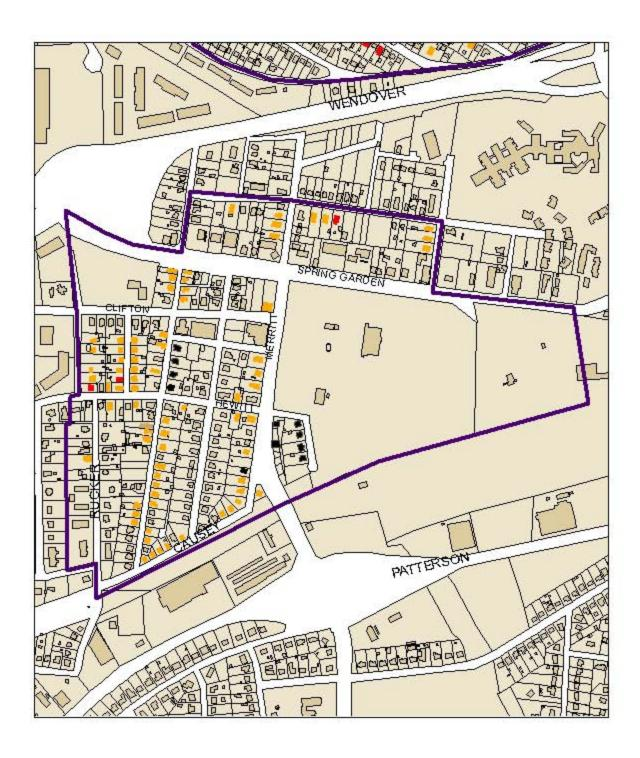
## McAdoo Heights Survey Area





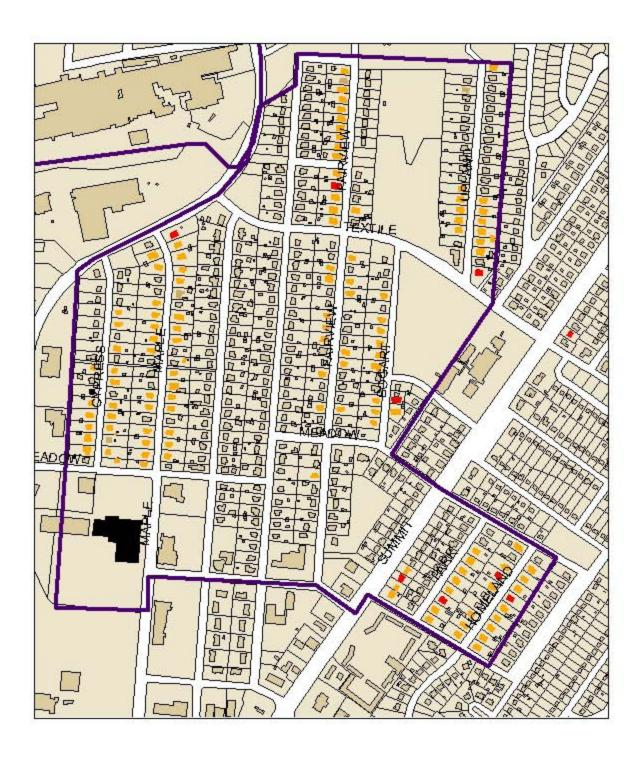
## Piedmont Heights Survey Area






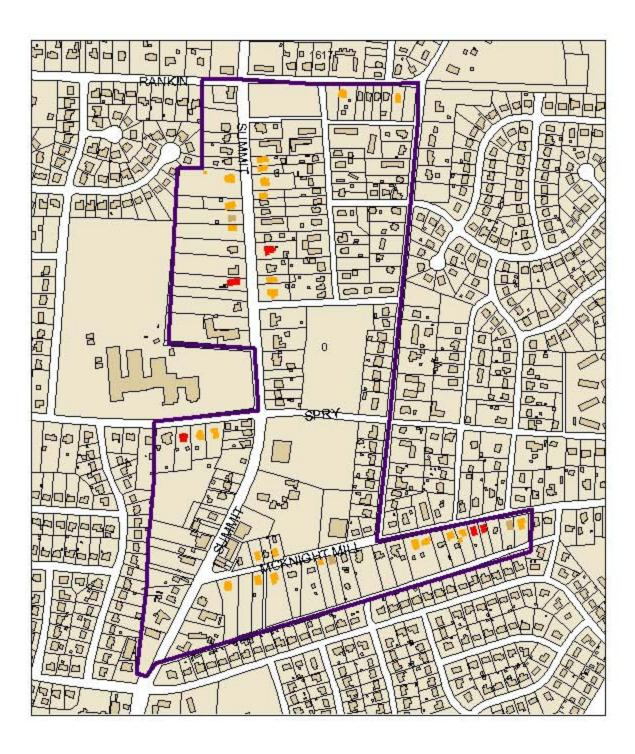
## Pomona Mill Survey Area






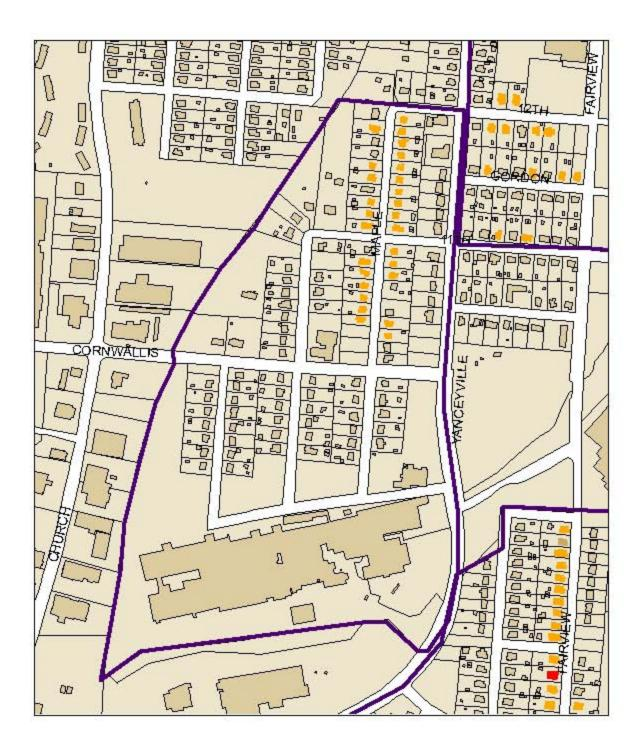
## Proximity Survey Area






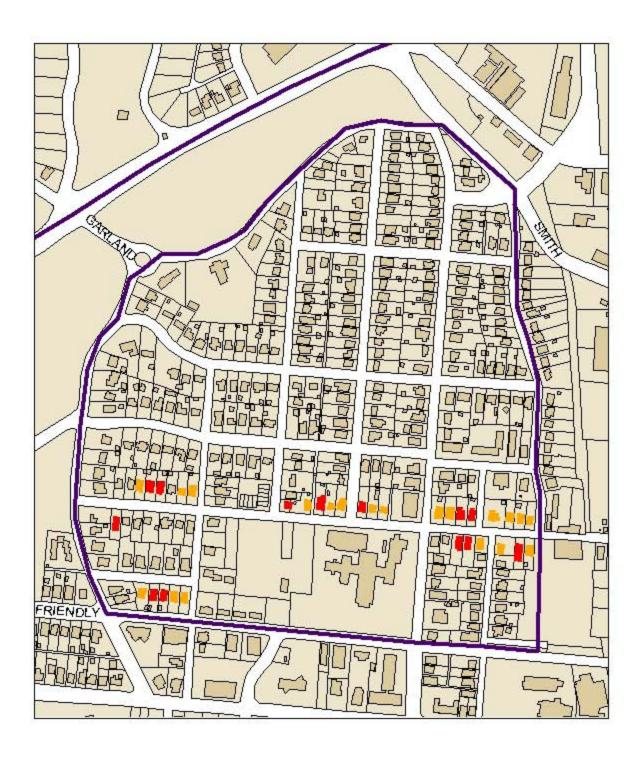
## Rankin Survey Area





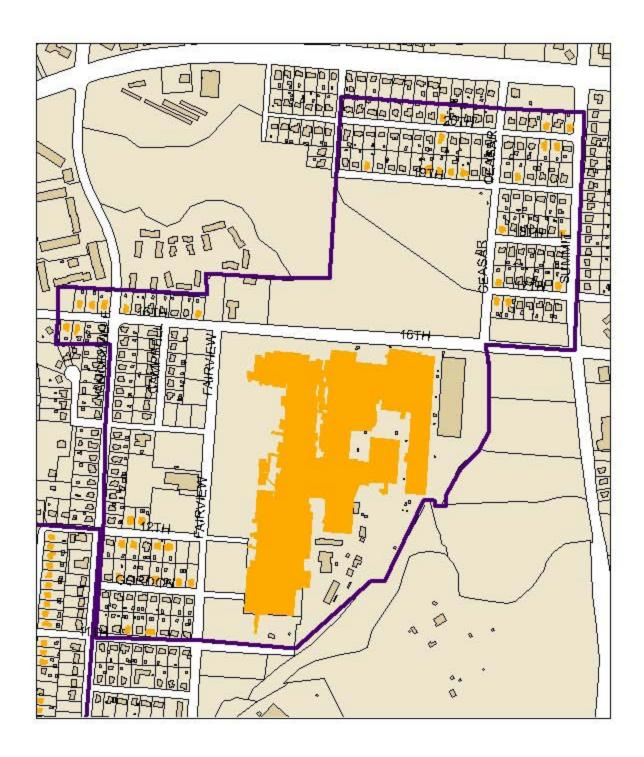
## Revolution Survey Area






## Westerwood Survey Area





## White Oak Survey Area



# Appendix D List of Demolished Properties

			Database
Survey site #	Address	Neighborhood	Entry
262	212 MLK	Asheboro Street	no
282	1409 Randolph Avenue	Asheboro Street	no
5708	1007 MLK	Asheboro Street	no
5712	358 MLK	Asheboro Street	no
5718	1214 Randolph Avenue	Asheboro Street	no
	1524 Randolph Avenue	Asheboro Street	no
5731	718 Ross Avenue	Asheboro Street	no
5732	720 Ross Avenue	Asheboro Street	no
5737	113 E McCulloch St	Asheboro Street	no
5740	214 E McCulloch	Asheboro Street	no
5743	402 E McCulloch	Asheboro Street	no
5751	515 Julian St	Asheboro Street	no
6222	1110 Pearson St	Asheboro Street	no
5694	704 Tuscaloosa St	Asheboro Street	yes
5698	709 Tuscaloosa St	Asheboro Street	yes
5709	1201 MLK	Asheboro Street	yes
5739	210 E McCulloch	Asheboro Street	yes
5746	410 E McCulloch	Asheboro Street	yes
5755	525 Julian St	Asheboro Street	yes
5768	612 Julian St	Asheboro Street	yes
5802	1211 Pearson St	Asheboro Street	yes
5849	728 Julian St	Asheboro Street	yes
5220	103 Huffine Mill Rd	Bessemer	no
5264	3607 Calumet St	Bessemer	no
5277	602 Elwell Ave	Bessemer	no
5302	107Holt Ave	Bessemer	no
	2816 E Market St	Bessemer	no
5325	2909 E Market St	Bessemer	no
5327	2923 E Market St	Bessemer	no
342	617 Joseph Terrace	Bessemer	yes
	3501 Alton Street	Bessemer	yes
5273	3609 Delancy St	Bessemer	yes
	203 Holt Ave	Bessemer	yes
	205 Holt Ave	Bessemer	yes
5323	2817 E Market St	Bessemer	yes
5332	3001 E Market St	Bessemer	yes
	2904 E Bessemer	Bessemer	yes
	1734 Phillips Ave	Edgeville	no
	1632 Ball Street	Edgeville	yes
	1615 Ball Street	Edgeville	yes
	1602 Ridgewood Ave	Edgeville	yes
	NW Friendly and Muir's Chapel	Guilford College	no
	Fleming Road	Guilford College	no
	6105 W. Friendly Road	Guilford College	no
	301 College Road	Guilford College	no
	703 Francis King St	Guilford College	no
	5889 Old Oak Rdge Rd	Guilford College	no
	2870 Horsepen Creek Road	Guilford College	no
	SW New Garden and Horsepen Creek	Guilford College	no

			Database
Survey site #	Address	Neighborhood	Entry
	W side Muir's Chapel; north of Tower Road	Guilford College	yes
	711 Francis King St	Guilford College	yes
	1409 New Garden Rd	Guilford College	yes
	1101 New Garden Rd	Guilford College	yes
	5605 W. Friendly Road	Guilford College	yes
	6213 Ballinger Road	Guilford College	yes
	3301 Spring Garden St	Guilford College	yes
5094	4327 Harvard Ave	Highland Park West	no
5545	321 Charles Street	Jason's Ham Town	no
5549	315 Charles Street	Jason's Ham Town	no
5569	3106 N Church Street	Jason's Ham Town	no
5571	3111 N Church Street	Jason's Ham Town	no
5579	3006 Henry Street	Jason's Ham Town	no
5585	3101 Iris Place	Jason's Ham Town	no
5589	320 New Street	Jason's Ham Town	no
5591	314 New Street	Jason's Ham Town	no
5592	312 New Street	Jason's Ham Town	no
5593	311 New Street	Jason's Ham Town	no
	316 Charles Street	Jason's Ham Town	yes
	302 Charles Street	Jason's Ham Town	yes
	3000 N Church Street	Jason's Ham Town	yes
	221 Field Street	Jason's Ham Town	yes
	213 Field Street	Jason's Ham Town	yes
	3118 Henry Street	Jason's Ham Town	yes
	321 New Street	Jason's Ham Town	yes
	2007Hassall St	Jonesboro	no
	203 Hassall St	Jonesboro	no
	205 Hassall St	Jonesboro	yes
	208 Hassall St	Jonesboro	yes
	211 Hassall St	Jonesboro	yes
	2008 Hassall St	Jonesboro	yes
	2002 Stamey St	Jonesboro	no
	2124 Byrd St	Jonesboro	no
	2314 Charlotte St	Jonesboro	no
	119 Huffman Street	Jonesboro	no
	203 Huffman Street	Jonesboro	no
	2012 Lutheran St	Jonesboro	no
	2001 Stamey St	Jonesboro	yes
	2005 Stamey St	Jonesboro	
	2005 Stamey St 208 Gant St	Jonesboro	yes
	2010 Hassell	Jonesboro	yes
	2305 Charlotte St	Jonesboro	yes
	2103 Georgia Street	McAdoo Heights	yes
	2105 Georgia Street 2105 Georgia Street	<u> </u>	no
	ÿ	McAdoo Heights	no
	2108 Georgia Street	McAdoo Heights	no
	2110 Georgia Street	McAdoo Heights	no
	2113 Georgia Street	McAdoo Heights	no
	109 E Newlyn Street	McAdoo Heights	no
5692	210 State Street	McAdoo Heights	no

			Database
Survey site #	Address	Neighborhood	Entry
5639	1601 Buffalo	McAdoo Heights	yes
5651	2100 Georgia Street	McAdoo Heights	yes
5653	2104 Georgia Street	McAdoo Heights	yes
5674	209 E Newlyn Street	McAdoo Heights	yes
5059	1709 Holbrook Street	Piedmont Heights	no
5086	1200 Van Wert St	Piedmont Heights	no
5038	1012 Fuller Street	Piedmont Heights	yes
5052	1709 Grove Street	Piedmont Heights	yes
5057	1515 Holbrook Street	Piedmont Heights	yes
5058	1706 Holbrook Street	Piedmont Heights	yes
6151	1119Van Wert St	Piedmont Heights	yes
5809	807 Cranbrook Drive	Pomona Mill	no
5810	809 Cranbrook Drive	Pomona Mill	no
5826	1006 Cranbrook Drive	Pomona Mill	no
5844	1003 Merritt Drive	Pomona Mill	no
5845	1007 Merritt Drive	Pomona Mill	no
5847	1015 Merritt Drive	Pomona Mill	no
6218	1002 Blunt Street	Pomona Mill	no
6219	1004 Blunt Street	Pomona Mill	no
6220	1006 Blunt Street	Pomona Mill	no
6221	1008 Blunt Street	Pomona Mill	no
5812	811 Cranbrook Drive	Pomona Mill	yes
5813	813 Cranbrook Drive	Pomona Mill	yes
5848	1018 Merritt Drive	Pomona Mill	yes
1651	1203 Maple Street	Proximity	yes
	1404 Plymouth Street	S Greensboro	no
	305 Murray Street	S Greensboro	no
5449	1306 Randolph Avenue	S Greensboro	no
	1709 MLK	S Greensboro	no
5496	1807 MLK	S Greensboro	no
5507	1909 MLK	S Greensboro	no
5508	1913 MLK	S Greensboro	no
5514	2018 MLK	S Greensboro	no
5532	1226 MLK	S Greensboro	no
5415	904 Harrington St.	S Greensboro	yes
	906 Harrington St.	S Greensboro	yes
	1210 Randolph Avenue	S Greensboro	yes
	1409 Randolph Avenue	S Greensboro	yes
	1103 MLK	S Greensboro	yes
5475	1105 MLK	S Greensboro	yes
5492	1717 MLK	S Greensboro	yes
5498	1811 MLK	S Greensboro	yes
5501	1817 MLK	S Greensboro	yes
5509	2005 MLK	S Greensboro	yes
5411	907 Guilford Ave	Westerwood	no
5877	1416 Nineteenth Street	White Oak	no

## **Appendix E Qualifications of Circa, Inc. Staff**



### April Montgomery, AICP Principal and Preservation Planner

#### **Education**

M.A in Urban and Regional Planning, 1997, University of Florida

BA in History, 1995, Florida State University

#### **Professional** Qualifications

- · American Institute of **Certified Planners**
- · Secretary of the Interior's Standards for Architectural History

#### **Work History**

Inc.

1999-2001 NC State Historic Preservation Office

1997-99 Metropolitan **Davidson County Planning** Commission, Nashville, TN

#### PROFESSIONAL SERVICES CONTRACTS

RALEIGH HISTORIC DISTRICTS COMMISSION: Provided on-call staff support to the Raleigh Historic Districts Commission since 2001. Duties include: Certificate of Appropriateness review, design assistance to property owners, and staffing of commission meetings.

VILLAGE OF PINEHURST: Assisted with the development of design guidelines, the content and implementation of the local historic preservation ordinance. and the establishment of the preservation commission. Circa conducted several training sessions for the staff and commission and also attends public hearings to answer questions from the public.

CITY OF DURHAM, CITY OF RALEIGH AND WAKE COUNTY COMMUNITY DEVELOPMENT DEPARTMENTS: Circa has ongoing contracts with these local governments to provide federal Section 106 compliance for their Community Development Block Grant programs. Duties include the development of 2001-present Owner, Circa, rehabilitation plans that meet the Secretary of the Interior's Standards for Rehabilitation, Programmatic Agreement and Memorandum of Agreement preparation, identification of National Register-eligible districts and properties, conducting staff training workshops, and annual reporting to state and federal agencies.

#### **KEY PROJECTS**

WAKESTONE HISTORIC LANDSCAPE INVESTIGATION: Identification and evaluation of historic garden and landscape features at the Josephus Daniels House, a National Historic Landmark in Raleigh, NC.

GEORGETOWN SURVEY UPDATE, GEORGETOWN, SC: Served as Principal Investigator on a survey of 200 properties in Georgetown, SC. This survey focused on African American resources and was completed with a grant from the SC State Historic Preservation Office. The project included historical background research, historic context development, completion of SC survey forms, and the evaluation of properties using National Park Service standards.

RELATED EXPERIENCE: Ms. Montgomery serves as the Chair of the Lee County Parks and Recreation Commission and is a board member of the Montessori School of Sanford.



## Ellen Turco Principal and Architectural Historian

#### Education

M.A in Public History, 1995, North Carolina State University

BA in Philosophy, 1992, Eckerd College, St. Petersburg, FL

## Professional Qualifications

Secretary of the Interior's Standards for Architectural History

#### **Work History**

2001-present Owner, Circa, Inc.

1999-2001, Wake County Planning Department

1995-1999, NC State Historic Preservation Office

#### **KEY PROJECTS**

SANDY POINT, EDENTON, NC: Served as Principal Investigator/Preservation Planner in the execution of the Memorandum of Agreement for the Sandy Point development. Sandy Point is a Traditional Neighborhood Development on the north shore of Albemarle Sound in Chowan County. At the core of the development is an ante-bellum plantation. This project included the recordation and interpretation of the historic resources associated with the site and their incorporation into the development master plan developed by Duany Plater-Zyberk & Company.

ROANOKE PARK AND VANGUARD PARK NATIONAL REGISTER NOMINATIONS, RALEIGH, NC: Prepared National Register nominations for two historic district containing nearly 500 early twentieth-century resources including dwellings, parks and streets. Informational public meetings were held throughout the course of this year-long project.

TOWN OF SUFFOLK SURVEY UPDATE, SUFFOLK, VIRGINIA: The scope of this state-funded project was to survey, record and evaluate approximately 180 structures. This project focused on African American resources. Two National Register historic district boundary expansion reports were successfully completed.

PINEHURST HISTORIC RESOURCE SURVEY, PINEHURST, NC. This large-scale survey included residences, commercial, institutional and industrial buildings, golf courses and the overall resort landscape. The survey and our subsequent recommendations form the basis for the locally-zoned historic district boundary. A historic resource database was developed as part of this project.

TRIANGLE TRANSIT AUTHORITY REGIONAL RAIL MITIGATION, WAKE, ORANGE AND DURHAM COUNTIES: Met with TTA, prime contractor, local governments and community groups to develop ways to avoid or mitigate damaging effects of the rail project on historic properties and neighborhoods.

#### RELATED EXPERIENCE

Ms. Turco is a former member of the Board of Directors of the American Cultural Resources Association. Locally, she is a member Capital Area Preservation's Endangered Properties Committee.



### Debbie Bevin Architectural Historian

#### **Education**

M.A in Historic Preservation, 1993 Georgia State University

BA in Architectural History, 1988, University of Virginia

## Professional Qualifications

Secretary of the Interior's Standards for Architectural History

#### Work History

2003-present, Circa, Inc.

1994-1999, NC State Historic Preservation Office, Raleigh, NC

1993-1994, Historic Oak View, Wake County, NC

1989-1993, Georgia Trust for Historic Preservation, Atlanta, GA

1988-1999, National Register of Historic Places, Washington, DC

#### **KEY PROJECTS**

TELECOMMUNICATIONS TOWERS: Conduct cultural resource investigations required by NEPA, Section 106, and the FCC's Nationwide Programmatic Agreement for the construction of telecommunications towers throughout North Carolina, South Carolina and Virginia.

PITTSBORO BYPASS, CHATHAM COUNTY, NC: Served as principal investigator for NCDOT's proposed US 15-501 bypass of Pittsboro. Conducted Phase I survey of approximately 450 resources within the project area and provided preliminary determinations of National Register eligibility.

I-85 IMPROVEMENTS, CABARRUS & ROWAN COUNTIES, NC: Served as principal investigator for NCDOT's proposed improvements to I-85. Conducted Phase II survey of approximately 100 resources within the project area, including intensive evaluation for National Register eligibility.

RAIL SAFETY PROJECTS: Served as principal investigator for evaluation of NCDOT's proposed rail crossing improvements for the years 2004-2006. Identified historic properties potentially affected by improvements to 300 rail crossings.